Quaternary Science Reviews August 2010, Volume 29, Issues 17-18, Pages 2010-2026 http://dx.doi.org/10.1016/j.quascirev.2010.04.016 © 2010 Elsevier Ltd All rights reserved.

Deepwater carbonate deposition in response to re-flooding of carbonate bank and atoll-tops at glacial terminations

Stéphan J. Jorry^{a, b, *}, André W. Droxler^b and Jason M. Francis^{b, c}

^a IFREMER, Department of Marine Geosciences, BP 70, 29280 Plouzané, France

^b Rice University, Department of Earth Science, MS126, PO Box 1892, Houston TX 77051-1892, USA

^c Chevron Energy Technology Company, 1500 Louisiana, Houston TX 77002-8001, USA

*: Corresponding author : Stéphan J. Jorry, Tel.: +33 298224232; fax: +33 298224570, email address : stephan.jorry@ifremer.fr

Abstract:

The late Quaternary has experienced large glacial/interglacial climatic variations and related 10's to 100 meters high-amplitude sea level fluctuations at Milankovich frequencies from 10's to 100 kyr during which carbonate platform tops have been exposed and re-flooded in many occasions. This study focuses on the accumulation of calci-turbidites, the aragonite onset/sharp increase in fine sediments and their timing in deep basins adjacent to carbonate platforms. A particular emphasis is developed on the occurrence of the first gravity flow event and aragonite onset/sharp increase and their linkage to the initial re-flooding of the platform tops during deglaciations. Three basins adjacent to isolated platforms in the Bahamas, the Northern Nicaragua Rise, and the Gulf of Papua, were selected to represent pure carbonate versus mixed systems, in guiescent versus tectonically active settings, and various carbonate bank top morphologies, ranging from atoll to relatively deeply and narrowly flooded flat top banks. In spite of these differences, each record illustrates a clear relationship between the timing of platform top re-flooding and initiation of significant carbonate export by gravity flows and low-density plumes into the surrounding basins. The concept of "re-flooding window" is introduced to characterize the prolific period of time during which bank and atoll-tops are flooded enough to produce large export of bank-derived aragonite and of calci-turbidites in adjacent basins. According to our datasets, the main re-flooding windows have occurred mainly on the last part of the sea level rise at each glacial termination (T), those periods being marked by some of the highest rates of sea level rise. The analysis of a long-piston core from the earthquakes-prone Walton Basin (Northern Nicaragua Rise) demonstrates that sea level, not seismic activities, played a major role as trigger mechanism for the initiation of gravity flows since the last four glacial/interglacial transitions, and supports the existence of an extra glacial termination during the early portion of the transition from MIS 7.4 to MIS 7.3 (TIIIA).

1. INTRODUCTION

Late Quaternary climate changes have triggered periodic large-scale oscillations of sea level at glacial/interglacial transitions, during which atoll and carbonate bank-tops have been exposed and flooded. Once isolated carbonate bank and shelf tops are re-flooded during interglacial times, they become important producers of large volumes of neritic sediments (fine aragonite and magnesian calcite), excess sediment being exported by plumes (Mullins et al., 1984; Glaser and Droxler, 1993; Wilson and Roberts, 1995) and gravity flows to the adjacent deep sea (Droxler et al., 1983; Droxler and Schlager, 1985;

Glaser and Droxler, 1991; Schlager et al., 1994; Andresen et al., 2003). Previous data sets lack resolution to address the linkage between initial bank top re-flooding and first calciturbidite deposition in adjacent basins. This concept can be tested during the last glacial cycle, because sea level (eustatic) is well established for the last termination (TI) and the last glacial cycle (Yokoyama et al., 2000; Lambeck and Chappell, 2001; Alley et al., 2003; Siddall et al., 2003; Alley et al., 2005).

Observations of the last glacial cycle have clearly demonstrated for sometime that periplatform sediments accumulating on slopes and basins adjacent to carbonate platforms bear the record of sea-level fluctuations (Droxler et al., 1983; Droxler and Schlager, 1985; Schlager et al., 1994; Andresen et al., 2003; Lantzsch et al., 2007). Sea-level changes and turbidite accumulation in deep basins directly adjacent to isolated carbonate platforms are fundamentally linked to two parameters. The water depth of the bank tops and atoll lagoons is an important factor controlling the shallow water neritic carbonate production, which has been dramatically disturbed during late Quaternary high amplitude sea-level changes. At glacial periods, most of the carbonate platforms have been exposed and karstified (Purdy, 1974; Gischler et al., 2000; Walker et al., 2008). During interglacials, the optimum water depth for carbonate production on bank tops and atoll lagoons is intimately linked to the type of carbonate producers. Assuming that sediment production presently occurs on the shallow banks and atolls, the observed thin sediment covers and its coarse nature attest to the fact that sediments presently are not accumulating in significant quantities on platform tops to fill up the available accommodation space (Hine et al., 1988; Triffleman, 1989; Milliman et al., 1993; MacKinnon and Jones, 2001; Gischler, 2003) and the majority of the sediments are exported toward the deeper periplatform environments.

In relation to the bathymetry of carbonate bank tops and atoll lagoons, sea level amplitude is an important parameter to estimate intervals when bank tops and atoll lagoons were subaerially exposed and flooded. Sea level curves are well constrained for the last glacial cycle (Lambeck and Chappell, 2001; Lea et al., 2002; Cutler et al., 2003; Siddall et al., 2003; Thompson and Goldstein, 2005), and of better resolution for the last 20 ky (Fairbanks, 1989; Bard et al., 1990; Edwards et al., 1993; Hanebuth et al., 2000; Yokoyama et al., 2000; Camoin et al., 2004; Clark et al., 2004; Alley et al., 2005; Clark et al., 2009). However, estimating intervals of exposure becomes more difficult when the observations are older than the last glacial cycle because sea level curves past 150 kyr are not well-constrained. In general, the details of the sea level curve for the interval prior to 130 kyr remain elusive, primarily due to a progressive loss in the resolution of the U-series chronometer, coupled to a lack of well-preserved coral in older fossil reefs. Nevertheless, the most recent published sea level reconstructions based on stable oxygen isotope analyses of planktonic foraminifera and bulk sediments from the Red Sea reveal a strong correlation in multimillennial timescales between global sea level and Antarctic/global temperature over the past five glacial cycles (Rohling et al., 2009). Rapid sea level rise during glacial terminations occurs just after, or synchronous to, the increase in Northern Hemisphere summer insolation. These large and rapid amplitude climatic oscillations associated with glacial terminations are likely due to strong non-linearity of ice sheet dynamics during growth and decay (Cutler et al., 2003; Thompson and Goldstein, 2006; Rohling et al., 2008; Dutton et al., 2009).

In this paper, we are using the depositional frequency of calci-turbidite vs. isotopic stratigraphy and mineralogy in order to evaluate the impact of platform top re-flooding on carbonate productivity and export to adjacent slopes and basins, at each glacial/interglacial transitions since the MIS 12 / MIS 11 boundary. We present results based on the integration of deep-sea sediment cores collected in two different pure carbonate systems (the tectonically active zone of the Northern Nicaragua Rise and the relatively tectonically stable area of the Great Bahama Bank) and in a mixed carbonate/siliciclastic system from the Gulf of Papua.

2. PHYSICAL SETTINGS

2.1. Gulf of Papua

The Gulf of Papua, broadly defined, comprises ~150,000 km² of the northwestern Coral Sea between the southern coast of Papua New Guinea and the northeast coast of Australia (Figure 1A). Several major rivers, most notably the Fly, drain into the Gulf of Papua on the northwest coast, delivering some 200 to 300 megatonnes per year of siliciclastic sediment to the inner shelf ((Harris et al., 1993; Milliman, 1995). In the southwest Gulf of Papua, the Great Barrier Reef on the middle to outer shelf and several atoll systems established since the Oligocene on tectonic ridges (Tcherepanov et al., 2008) produce substantial amounts of carbonate material (Harris et al., 1993; e.g., Francis, 2007; Jorry et al., 2008). Both siliciclastic and neritic carbonate sediments are reworked from the shelf and platforms to adjacent slopes and basins of the Gulf of Papua, although at different rates depending on location (Brunskill et al., 1995; Walsh and Nittrouer, 2003; Francis, 2007; Jorry et al., 2008).

Surface waters of the Gulf of Papua lie within the latitudinal band of tropical waters characterized by relatively high temperatures of 25°-29°C. The surface waters of the outer shelf and Gulf of Papua basin are generally well mixed to a depth of ~100 m and typically express normal marine salinities of ~34.5-35.5% (Pickard et al., 1977; Wolanski et al., 1995). These waters are predominately brought into the Gulf of Papua by the westward flowing South Equatorial Current, producing overall convergence in the region (Wyrtki, 1962; Pickard et al., 1977). Surface circulation in the Gulf of Papua is dominated by a clockwise gyre generated under the influence the Coral Sea Coastal Current (Wolanski et al., 1995; Slingerland et al., 2008).

Several large atolls are located in the Gulf of Papua. These include the Portlock Reef partially attached to the shelf edge, and detached - isolated Ashmore, Boot, and Eastern Fields Reefs. These atolls are typical long-lived rimmed reefs (Tcherepanov et al., 2008) reaching present sea level. Their shallow lagoons have common water depths of 40-55 m (Webster, pers. com.; Jorry et al., 2008). Foraminifers, coral reefs and bryozoans are considered as dominant producers on top of Eastern Fields and Ashmore atolls. As no data is available from literature for these atolls, this assumption is based on the grain composition observed in calci-turbidites (after Jorry et al., 2008).

The central part of Pandora Trough is characterized by a very flat seafloor (Figure 1A), bathymetry typical for an enclosed basin filled with thick siliciclastic sandy/muddy turbidites and intervening hemipelagic sediments (Jorry et al., 2008). Ashmore Trough is a SSW-NNE slope basin rimmed by active carbonate reef systems on two sides (Figure 1A): the northern extension of the Great Barrier Reef and Ashmore, Boot, and Portlock Reefs forms to the west and the east of Ashmore Trough, respectively, two fairly continuous neritic carbonate systems (Francis et al., 2008). Surface sediment in Ashmore Trough is dominated

by carbonate material (80 to 95%), principally a mixture of pelagic microfossils and neritic material shed from surrounding reef systems (Carson et al., 2008; Francis et al., 2008; Muhammad et al., 2008).

2.2. Bahamas

With a surface area of almost 1.1×10^5 km², the Great Bahama Bank (GBB) is the largest shallow water carbonate platform of the Bahamian archipelago with an average water depth of less than 10 m (e.g., Boss and Rasmussen, 1995). The GBB is positioned in the subtropical temperate climate belt, which is influenced by variations in strength and direction of the northeasterly trade winds. The North Atlantic Subtropical Gyre, which is largely wind driven, is the major source of water masses delivered to GBB (Atkinson et al., 1995; Leaman et al., 1995). Most of these surface water masses enter in the Lesser Antilles through various passages (Wajsowicz, 2002). A smaller portion (approximately 20%) enters the Caribbean Sea through the Windward Passage between Cuba and Hispaniola (Schmitz and Richardson, 1991). A more complete synthesis about currents and oceanographic circulation of the Caribbean zone is proposed in Reijmer et al. (2009).

Tectonically, the Bahamian islands appear to be quiescent. All emergent portions of Bahamian platforms consist entirely of Late Quaternary shallow-water and aeolian carbonates (Carew and Mylroie, 1985; Hearty and Kindler, 1993) which show no sign of tectonically-induced deformation, although vertical failure surfaces associated with large mass-wasting events are known (Daugherty et al., 1987). Data from fossil coral reefs and flank margin caves indicate that all Bahamian banks on which there are islands have been tectonically stable, and behaving similarly, for at least the past several hundred thousand years (Carew and Mylroie, 1995).

The facies, grain-size, and mineralogy distribution patterns on GBB show a currentdominated sedimentation pattern with a clear distinction between the outer edge and the inner platform (Reijmer et al., 2009, and references herein). Skeletal (coral fragments, calcareous green algae, benthic foraminifera, gastropods, echinoderm spines and fragments, serpulids, ostracods, bryozoans, sponge spicules, and others) and non-skeletal components (peloids, ooids, grapestones, clasts) constitute the main carbonate production on top of the Great Bahama Bank (Reijmer et al., 2009). Carbonate mineralogy on GBB is well documented and shows a dominance of aragonite on the platform top with minor highmagnesium and low-magnesium calcite (Purdy, 1963; Husseini and Matthews, 1972; Milliman, 1974; Milliman et al., 1993). Aragonite-rich material is produced during times, such as last interglacial (most of MIS 5) and since the last 6 kyr, when the Bahama bank tops are flooded during intervals of maximum sea level (Hine and Mullins, 1981; Milliman et al., 1993; Malone et al., 2001; Slowey et al., 2002). Platform top exposure during times of lower sealevel (e.g. MIS 4, MIS 3, MIS 2) leads to strong reduction or demise of carbonate neritic production, and almost complete cessation of neritic carbonate export towards the deep surroundings (Droxler and Schlager, 1985). Periplatform sediments that have accumulated in TOTO (a relatively flat-floored slightly tilted to the west, 1300-m-deep basin, surrounded by the wide shallow carbonate platform tops of Great Bahamas Bank, Figures 1B and Figure 1C) are excellent sediment archives recording bank top flooding and exposure and related neritic carbonate production and partial sediment export (Droxler and Schlager, 1985; Haak and Schlager, 1989).

2.3. Northern Nicaragua Rise

The Northern Nicaragua Rise is a 540 km wide, 1,350 km long ENE-WSW oriented topographic high in the western Caribbean Sea. Extending from Honduras and Nicaragua in the west to Jamaica in the east, the Northern Nicaragua Rise consists of several shallow-water carbonate banks and shelves separated by intervening basins and channels among them the Walton Basin (Figure 1D).

Most of the Caribbean Current flows over the Nicaragua Rise between the Caribbean shelf of Nicaragua and Honduras and the southern coast of Jamaica (Wust, 1964; Kinder et al., 1985; Hine et al., 1988). The relative strong flow results in current velocities over the banks of the Nicaragua Rise exceeding 20 cm/s (Hallock et al., 1988). This vigor explains the occurrence of coarse sediments on the bank and shelf tops as the effect of winnowing. Thus, the thin Holocene sediment cover found on the bank tops results from the export of the fine (silt and mud) bank-derived sediment which is deposited from suspension on the basin slopes (Glaser and Droxler, 1991; Triffleman et al., 1992; Glaser and Droxler, 1993; Duncan et al., 1999; Sepulcre et al., 2009).

The Northern Nicaragua Rise is known as a particularly tectonically active area that results from a complex tectonic history. The Northern Nicaragua Rise is part of an island-arc originating in the East Pacific during the Cretaceous (Perfit and Heezen, 1978; Pindell and Barrett, 1990). Throughout the Paleocene to early Eocene, structural deformation and rifting was widespread along the Northern Nicaragua Rise and on Jamaica (Holcombe et al., 1990). Perhaps the most important component in the tectonic history of this portion of the Northern Nicaragua Rise is the formation of the Cayman Trough during the early to middle Eocene

(Holcombe et al., 1973; Rosencrantz and Sclater, 1986; Rosencrantz et al., 1988). Partly due to the lack of terrigenous deposition, the late Eocene to middle Miocene is believed to be a time of tectonic quiescence in Jamaica (Arden, 1975) and along the Nicaragua Rise where shallow carbonate platforms were flourishing (Cunningham, 1998; Duncan et al., 1999; Mutti et al., 2005). Final emergence of Jamaica and southward tilting of the entire Northern Nicaragua Rise is thought to have occurred during the late middle Miocene in response to major lateral movement along the Cayman Trough (Arden, 1975; Cunningham, 1998). There is evidence for continuing fault-movement and tilting of Jamaica and the NNR throughout much of the Neogene (Horsfield, 1975; Mann and Burke, 1990; Leroy et al., 1996).

The banks of the Northern Nicaragua Rise consist of nearly pure carbonate material, except near Jamaica and Central America where a large siliciclastic component has been added to the carbonate component (Arden, 1975). Algal, mollusk, sponge and foraminiferal debris with some coral fragments form the primary components of the sediment on top of banks (Zans, 1958; Dolan, 1972; Reijmer and Andresen, 2007). Hallock et al. (1988) suggest that the high concentration of nutrients in the waters passing over the Nicaragua Rise is detrimental to the growth of hermatypic corals. This explains the prominence of *Halimeda* on the bank and shelf tops and their upper margins. Bands of *Halimeda* bioherms, growing on the rims of isolated banks and shelves of the Northern Nicaragua Rise, have been frequently observed (Roberts and Murray, 1983; Hine et al., 1988; Triffleman, 1989). Dolan (1972) described *Halimeda* meadows on Pedro Bank.

Pedro Bank lies at the north-eastern extension of the Northern Nicaragua Rise. Contrary to the flat-topped shallow Great Bahama Bank, Pedro Bank is a northward sloping platform in which 80% of the bank lies within water depths of 20-40 meters below sea level (Zans, 1958; Triffleman et al., 1992). It can be assumed that small areas around the northern to northwestern edge of Pedro Bank (which lay in a water depth of about 60-65 meters below sea level, after Dullo (1997)) had the potential to remain flooded during periods in which sea level stood 30 to 50 m below present sea level (e.g. during the MIS 5 subglacial and rare times during MIS 3).

3. MATERIALS AND METHODS

Six cores (Figure 1, Table 1) were examined in this study. One gravity core MD05-2940 and one Calypso piston core MD05-2949 were collected during a 2005 PECTEN cruise aboard R/V *Marion Dufresne*. Core MD05-2940 was collected in the eastern basin floor of central Pandora Trough (Gulf of Papua), in one of a series of sub-circular, partially isolated

mini basins 50 km north of Eastern Fields reef. Core MD05-2949 was retrieved in the Ashmore Trough, a slope basin located between the Great Barrier Reef to the west and an atoll chain on its eastern border (Figure 1). Two piston cores, CH0288-035 and CH0288-108, collected during a cruise on the R/V *Cape Hatteras* in 1988, were collected in two flat-floored mini basins in the northern part of Walton Basin (Northern Nicaragua Rise, eastern Caribbean Sea, Figure 1). In 2003, a CALYPSO piston core MD03-2632 was retrieved at the same location as core CH0288-108 north of Pedro Bank during a 2003 IMAGES XI – PICASSO cruise aboard R/V *Marion Dufresne*. A piston core P7102-14 collected in the Cul de Sac from Tongue of the Ocean (TOTO), Bahamas, in 1971 on R/V *Pillsbury*, was also studied (Figure 1).

Oxygen isotopic stratigraphy of core MD05-2940 was previously established by Jorry et al. (2008). The stratigraphy of cores CH0288-035 and CH0288-108 derives from the δ^{18} O curves published by Glaser (1991) and Andresen et al. (2003). For this study, oxygen isotope analyses were conducted on small batches of monospecific planktonic foraminifera that calcify in the surface mixed layer: *Globigerinoides ruber* for core P7102-14 (TOTO) and *Globigerinoides sacculifer* (without the final sac-like chamber) for cores MD05-2949 (Ashmore Trough) and MD03-2632 (Walton Basin). Samples were collected in layers composed of pelagic periplatform carbonate, purposely excluding turbidites. On average, 10 specimens were picked from the >250 µm fraction. Using a common 100% phosphoric acid bath at 90 degrees C, 20-50 µgrams of sample were reacted and analyzed using a GV Instruments Optima isotope ratio mass spectrometer at University of California, Davis. Isotope values are reported in delta notation relative to V-PDB. Repeated analyses of a marble working standard (calibrated against the international standard NBS-19) indicate an accuracy and precision of 0.05 ‰ (1 σ).

Six AMS dates were also obtained in cores MD05-2949 and CH0288-035 (Table 2). For each measurement, approximately 500 specimens of *G. ruber* and *G. sacculifer* were picked from the >250 μ m fraction, washed in an ultrasonic bath with distilled water, and dried. These aliquots were then analyzed at the AMS laboratory at University of California, Irvine. Reported radiocarbon ages have been corrected for a marine reservoir effect of 400 years and converted to calendar years using CALIB Rev 5.0/Marine04 data set (Stuiver and Reimer, 1993; Hughen et al., 2004; Stuiver et al., 2005). We used a regional reservoir-age correction Δ R of 30 yr for core CH0288-035 (Reimer and Reimer, 2001), assuming it to be invariant with time. All ages are reported in thousands of years before present (kyr BP), where Present is defined as 1950 AD.

8

The <63 μ m fraction of sediment was used to determine carbonate mineralogy on cores MD05-2940, MD05-2949, and CH0288-035. Carbonate mineralogy was determined on samples by x-ray diffraction. Analyses were conducted using a Rigaku X-ray diffractometer housed at Rice University. All samples were analyzed at 2 kV and 2 mA through a scan from 25° to 31° and a scanning speed of 0.25° per minute. Peak areas for aragonite, HMC, and LMC were measured using JADE 6.1 software (Material Data Inc., Livermore, CA, USA), and used to determine their relative proportions. The aragonite proportion was determined by comparison to a calibration curve generated by x-ray diffraction analyses of known mixtures of research grade aragonite with coccolith calcite.

Linear sedimentation rates (LSRs) were determined in core MD05-2940 (down to 220 cm, corresponding to the Holocene interval) and core MD05-2949 by dividing thicknesses of sediment by the time they represent. Such calculations render constant sedimentation rates between age datums, and do not account for compaction or potential hiatuses between age datums. Aragonite mass accumulation rates (MARs) were then determined by:

$$MAR_{Ar} = wt\%_{Ar} \times \rho_{db} \times LSR$$
,

where wt%_{Ar} is the aragonite mass fraction, and ρ_{db} was the dry bulk density calculated by:

$$\rho_{db} = \rho_b - (FP \times \rho_{water})$$

Bulk density (ρ_b) and fractional porosity (FP) were measured by using a multisensor track system onboard the RV *Marion Dufresne*.

Oxygen stable isotopes, MAR Aragonite, % of fine Aragonite, and age model are presented in Appendix 1.

4. RESULTS

4.1. Age model

Core chronostratigraphies were established through integration of radiocarbon dating and high-resolution planktic oxygen isotope stratigraphy, and include biostratigraphic markers for cores MD05-2949 and MD03-2632 (Figure 2). Calibrated radiocarbon dates were used as the primary age tie points over the last ~ 43 kyr cal BP while oxygen isotope stratigraphy was primarily used to establish the chronostratigraphy prior to this date. Distinct peaks and troughs in the oxygen isotope records were correlated to and dated with the LR04 stacked benthic oxygen isotopic record of Lisiecki and Raymo (2005) (Figure 2).

In total, 535 δ^{18} O measurements on *G. ruber* (white) and *G. sacculifer* were generated and analyzed in this study (see Appendix 1). In addition to anchoring the robust chronostratigraphy, these δ^{18} O data also allowed interpretation of sea-level fluctuations and marine isoptope stages (Emiliani, 1955; Shackleton and Opdyke, 1977).

Stratigraphy of core MD05-2940 was established by Jorry et al. (2008). Based on down core variations in the δ^{18} O of planktic foraminifers *G. sacculifer* and on ¹⁴C AMS dates, this core spans from LGM to late Holocene and records the last glacial-to-interglacial transition (Figure 3). In core MD05-2949, the last occurrence of pink-pigmented *G. ruber* indicates the transition between MIS6 and MIS 5 (Thompson et al., 1979). In the lowest section of core MD03-2632, the last occurrence of *P. lacunosa* indicates that the core reaches MIS 12 (Thierstein et al., 1977) (Figure 2).

Stratigraphy of core CH0288-35 includes the δ^{18} O curve published by Glaser (1991) and Andresen et al. (2003). The glacial-interglacial stratigraphy of core P7102-14, initially based on the identification of aragonite-rich and aragonite-poor intervals (Droxler and Schlager, 1985), has been completed with new δ^{18} O measurements on *G. ruber* (white). Both cores record the last glacial-interglacial cycle (Figure 2).

4.2. Lithostratigraphy

The lower part of core MD-40 is composed of siliciclastic sandy turbidites and muddy turbidites corresponding to LGM (Jorry et al., 2008). The turbidites are separated by intervening layers rich in pelagic carbonates (hemipelagic), which become more frequent up the core. The siliciclastic turbidites disappear up the cores and are not recognized in the Holocene, which consists only of pelagic relatively carbonate-rich sediment. Once the siliciclastic sandy turbidite layers disappear in the core, 1 dm-thick calciturbidite is observed on the upper part of the core.

According to the study of Francis (2007), sediments in core MD05-2949 contain varying amounts of pelagic and neritic carbonate, as well as siliciclastic components. The

fine (<63µm) size fraction consists of significant amounts of siliciclastic material, predominately quartz, feldspar, and clay minerals as well as carbonate (aragonite, high- and low-magnesium calcite). The coarse (>63µm) size fraction is dominated by pelagic carbonate particles, primarily planktic foraminifers and pteropods, with minimal benthic constituents (e.g., benthic foraminifers, ostracods, echinoderm fragments, sponge spicules).

Sediments of core P7102-14 are dominated by periplatform ooze and calci-turbidites (Droxler and Schlager, 1985; Haak and Schlager, 1989). Calci-turbidites are characterized by a sharp base, a graded bedding, parallel laminations or ripple cross laminations, a packstone or grainstone texture, and abundant shallow-water carbonate grains such as ooids, pellets, and neritic skeletal grains. Glacial sediments contain more fragments of skeletal organisms, while interglacial sediments (which include calci-turbidites) have more pellets and ooids (Haak and Schlager, 1989).

In core CH0288-035, pelagic (really periplatform) carbonate sediments primarily consist of calcitic planktonic foraminifers and coccoliths with some aragonitic pteropods tests in the coarse (>63µm) size fraction (Glaser, 1991). The fine (>63µm) size fraction is made of bank-derived aragonite and magnesian calcite, and mostly coccolith-derived low magnesian calcite. Neritic carbonate sediments in the turbidite layers consist of sand-sized skeletal particles and fragments composed of algae (Halimeda), molluscs, sponges and benthic/planktic foraminifers (Andresen et al., 2003).

Core CH0288-108 correlates to the upper 6 m of a 19 m long sequence recovered in core MD03-2632 (Figure 1, Table 1) and represents approximately the last 450 kyr (Figure 2). The 19 m interval recovered in MD03-2632 alternates between fine periplatform sediments and a series of calci-turbidite layers. The fine periplatform sediment (aragonite and magnesian calcite bank-derived particles) was transported from the carbonate platforms by sediment plumes that ultimately settled to the basin floor. Low magnesian calcite planktic foraminifer, pteropod, and coccolith tests settle from the upper part of the water column and accumulate on the sea floor like snow. In contrast, calci-turbidites record sudden punctuated mass-flow events.

4.3. Re-flooding of carbonate atoll-tops at TI: the example of the Gulf of Papua

The overall deglacial trend, expressed by a relatively gradual decrease of δ^{18} O values is illustrated in cores MD05-2940 and MD05-2949 (Figure 3). However the deglacial record is clearly interrupted by a significant reversal (beginning abruptly at ~12,5 kyr BP and ending at

~11,5 kyr BP, Figure 3), corresponding relatively well to the timing of the Younger Dryas cold period. The first warming/deglacial step, evidenced by low δ^{18} O values, corresponds most likely to the Bølling-Allerød interval during which the Meltwater pulse IA occurred (Figure 3). The second warming/deglacial step, clearly identified by an abrupt decrease of the δ^{18} O, corresponds to the Meltwater pulse IB (Figure 3). This two-step deglaciation is marked by the deposition of a calci-turbidite in MD05-2940 and in additional two Pandora Trough cores described in Jorry et al. (2008). Based on ¹⁴C ages, the timing of calci-turbidite deposition appears to be a synchronous event between 11,5 to 11 kyr BP extending across Pandora Trough.

An abrupt onset of fine aragonite is detected both in Ashmore (Francis, 2007) and Pandora Troughs (Jorry et al., 2008). Maximum aragonite MARs (up to ~ 13 g/cm²×kyr in core MD05-2940 and ~11 g/cm²×kyr in core MD05-2949) typically occur during the sea level transgression and reach a maximum during the MIS 1 highstand (Figure 3). According to our age model, the onset of bank-derived fine aragonite in both Pandora and Ashmore Troughs is contemporaneous to the deposition of a calci-turbidite in the central part of Pandora Trough during Meltwater pulse IB. Relative sea-level records from far-field sites (Alley et al., 2005) show that sea level rose at about -55 to -40 m below present sea level at Meltwater pulse IB (Figure 3). Considering that lagoon depths of Ashmore and Eastern Fields atolls are ranging between 40 and 55 m, we conclude that the re-flooding of platform tops triggered the re-initiation of neritic carbonate production and its immediate partial export towards the adjacent slopes and basins during the sea level rise interval following the Younger Dryas (Figure 3).

4.4. Re-flooding of carbonate bank and atoll-tops during the last glacial/interglacial cycle

Variation of the sedimentation in both Caribbean basins during the last glacial/interglacial cycle is well illustrated in both P7102-14 and CH0288-035 cores (Figure 4). In the Walton Basin, thin calci-turbidites have been deposited during last interglacial since Termination II (TII). These layers should coincide with the re-flooding of the majority of Pedro Bank at the end of MIS 6, when sea level rose at about 20 m below present-day sea level. The correspondence between both pure carbonate systems shows that the main calciturbidite depositional trend has been initiated during the final rise of the sea level at TII (Figure 4). The estimate of the precise timing of the first deglacial calci-turbidite is somewhat difficult due to limited resolution of the δ^{18} O stratigraphy at both sites. However, we compared

the ratio between the full δ^{18} O amplitude from MIS 6 to MIS 5.5 and the δ^{18} O value above the first deglacial calci-turbidite to approximate the relative timing of initial calci-turbidite deposition. The slightly different ratio observed in core P7102-14 (equal to 1) compared to that of core CH0288-035 (equal to 1.11) suggests that the onset of the first deglacial calci-turbidite is younger in TOTO than in the Walton Basin. This observation corresponds to the shallower depth of the Great Bahama Bank (0 to -15 m) compared to that of the Pedro Bank (-30m to -50m).

The precise timing of the re-flooding of isolated carbonate platforms at TII can be determined by using the high-resolution δ^{18} O stratigraphy and fluctuations of the MAR aragonite in core MD05-2949 from Ashmore Trough (Figure 1A and Figure 5A). At TI, the onset of aragonite corresponds to the re-flooding of adjacent carbonate platforms during the Meltwater pulse IB between 11,5 and 11,0 kyr BP (Figure 3) (Francis, 2007). Contemporaneous onset of aragonite has also been observed in three additional cores from the slope of Ashmore Trough close to the Great Barrier Reef (Francis, 2007). In focusing on TII, a good correspondence is observed between the $\delta^{18}O$ and the MAR aragonite fluctuations of core MD05-2949 and changes in sea level (Figure 5B and Figure 5C). The aragonite onset is detected at about 135 kyr BP and aragonite MAR reaches a maximum between 124 and 125 kyr BP (Francis, 2007). Between 120 and 121 kyr BP, aragonite MAR starts to decrease progressively to reach a minimum at about 110 kyr BP. Similar to the Meltwater pulse IB at TI, it appears that the onset of aragonite in Ashmore Trough has occurred during the last rise of the sea level at TII (Meltwater pulse IIB described by Esat et al. (1999)), when sea level rose at about -55 to -40 m below present sea level. It confirms that the final rise of the sea level between 130 and 136 kyr BP corresponds to a main window initiating the carbonate production on top of isolated carbonate platforms from the Bahamas, the Northern Nicaragua Rise, and the Gulf of Papua.

In spite of a shallower bathymetry at the top of the Great Bahama Bank, the return to calci-turbidite deposition at TI is observed first in the Tongue of the Ocean at about 6 kyr BP, while we documented the first occurrence of calci-turbidite in the Walton Basin about 3,8 kyr BP (Figure 4). In the Bahamas, the onset of fine aragonite is younger in TOTO (about 6 ka) than on the western margin of Great Bahama Bank where the onset has occurred at about 11 kyr BP (Droxler and Schlager, 1985; Slowey et al., 2002). This difference could be explained by the fact that the western margin of Great Bahama Bank is somewhat deeper than the central and eastern margin (Wilber et al., 1990). Concerning the Northern Nicaragua Rise, the absence of calci-turbidite deposition due the Pedro Bank-top re-flooding at the last deglaciation is observed in all cores from the Walton Basin north of Pedro Bank (CH0288-

035, CH0288-108, and MD03-2632, Figure 4 and Figure 6). Based on a previous study, it has been demonstrated that the deposition of calci-turbidites during the last deglaciation and the Holocene occurred preferentially in basins located south of the Pedro Bank (Andresen et al., 2003).

4.5. Re-flooding of Pedro Bank during the last four glacial terminations

The age model, based upon a reference δ^{18} O stratigraphy (Lisiecki and Raymo, 2005), shows that highest sedimentation rates occurred during highstands, corresponding to the main calci-turbidite depositional trends (Figure 6B). The lowest sedimentation rates correspond to glacial stages, i.e. to periods of low sea levels and to bank-top exposures. Significant stratigraphic hiatuses are observed at TIII, TIV and TV (Figure 6B). Erosional processes most likely induced these hiatuses during calci-turbidite deposition after bank-top re-flooding. Throughout the entire sedimentary record, the initiation of the calci-turbidites at each interglacial stage is consistent with the timing of the last four glacial terminations (TII, TIII, TIV and TV). Four corresponding re-flooding events can be defined according to a sea level high enough to flood the top of the Pedro Bank and to trigger the deposition of calciturbidites in the Walton basin (Figure 6B and Figure 6C). The deposition of a calci-turbidite is also detected at about 225 kyr BP. The timing of this specific gravity flow deposit nicely coincides with the recent recognition of an extra glacial termination (TIIIA) that takes place one precession cycle after TIII (Cheng et al., 2009). This Termination is bounded by the lowest and the highest insolation values in the last 400 kyr and is coupled with a rise of the sea level from -70 m to -25 m. The sea level rise corresponds to an important reflooding window and associated onset of carbonate production on Pedro Bank.

The analyses of Walton Basin cores illustrate that the model of highstand shedding is well defined in the last four interglacial stages. The first calci-turbidite at each interglacial occurs during each glacial termination itself, triggered by the re-flooding of the Pedro Banktop. This study in Walton Basin, an active tectonic region of Northern Nicaragua Rise (Horsfield, 1975; Mann and Burke, 1990; Leroy et al., 1996), also demonstrates that the timing of the first calci-turbidite deposition at each glacial/interglacial transition is not controlled by earthquakes, but rather by sea-level changes facilitating bank top re-flooding and re-initiation of neritic carbonate production.

5. DISCUSSION

This study confirms the strong ability of turbiditic systems to record the global late Quaternary climatic/eustatic fluctuations. Recent studies, based on high-resolution δ^{18} O stratigraphies, show that climate and sea-level changes at millennial timescale have a significant influence on the deep ocean sedimentation during the last deglaciation (Skene and Piper, 2003; Jorry et al., 2008; Toucanne et al., 2008; Lebreiro et al., 2009; Pierau et al., 2009).

Re-flooding of isolated carbonate platforms at glacial/interglacial transitions and the rapid export of sediment to the deepwater demonstrates the outstanding capability for carbonate banks to produce sediment after a long period of exposure. According to our findings, it appears that intermediate high sea levels during glacial times, e.g. MIS 8.5 at -40 \pm 20 m (Lea et al., 2002; Siddall et al., 2003; Bintanja et al., 2005; Rohling et al., 2009) and MIS 6.5 at -30 \pm 20 m (Lea et al., 2002), had no impact on the calci-turbidite deposition in basins adjacent to the banks. The overall sedimentation rates during these events were some of the lowest, and, therefore, preclude significant carbonate production. In this context, the calci-turbidite deposited during MIS 3 (Figure 4 and Figure 6) would then locally illustrate that the northern deeper part of Pedro Bank (Zans, 1958; Triffleman et al., 1992; Dullo, 1997) could have been re-flooded temporarily at that time.

The initiation of the most prolific periods for sediment production on carbonate platform tops appears to be intimately linked to the occurrence of glacial terminations, in particular during the second half of these terminations and before the highest sea levels. It suggests that periods of abrupt rises of the sea level at glacial terminations appears to be a fundamental parameter controlling the carbonate production on isolated carbonate platformtops, and then the initiation of calci-turbidite accumulation and fine aragonites in adjacent basins. According to our observations in the Gulf of Papua for TI (Figure 3), the initiation of the carbonate production on atoll tops has occurred very rapidly during Meltwater pulse IB, a period of time corresponding to high rates of sea-level rise (11 mm/yr according to Weaver et al. (2003)). In spite of differences in terms of rates and magnitude of sea level changes at TII (Esat et al., 1999; Siddall et al., 2006), the first deglacial calci-turbidites in TOTO and Walton Basin (Figure 4 and Figure 6) and the initial onset of bank-derived aragonite in Ashmore Trough (Figure 5) occurred during the second half of TII (Meltwater pulse IIB described by Esat et al. (1999)) when rates of sea level rise were very high, approximating 25 mm/yr (Rohling et al., 2008). Our dataset doesn't support any significant influence of the first meltwater pulse at TII (Meltwater pulse IIA described by Esat et al. (1999)) on the carbonate production of bank and atoll tops. Despite the absence of information concerning rates of sea-level rise at TIII, TIV and TV, a general pattern of rapid changes in sea level is expected

throughout the last glacial terminations, with rates close to 10 mm/yr. This is supported by the observed 1.2 \pm 0.1‰ shift in $\delta^{18}O_{water}$ over the last four glacial terminations (Lea et al., 2002).

The concept of "re-flooding window" is proposed for the first time in this study to characterize the very short period of time during which bank and atoll-tops are flooded at glacial terminations, re-initiating neritic carbonate production on bank and atoll tops. The timing of the re-flooding window is constrained by an optimal bathymetry on top of banks and atolls and the position of sea level during the marine incursion. The optimum bathymetry for all case studies could have been slightly different according to the type of carbonate producers. Because the most important carbonate production is observed during glacial terminations, the re-flooding window is obviously driven by the conjunction of external forcing parameters such as unusual rising of insolation, triggering the melting of glacial main ice sheets and, as a result, the rise of sea level at unusual high rates. This is confirmed by the occurrence of a calci-turbidite in the Walton Basin at TIIIA (Figure 6). This extra glacial termination, recently documented by Cheng et al. (2009), is the result of unusually low insolation that rapidly generates a large ice sheet, followed by unusually high insolation that triggers collapse. The return of the calci-turbidite deposition in the Walton Basin during TIIIA corroborates the strong relationships between glacial terminations and the carbonate production on bank and atoll-tops and immediate neritic carbonate export through plumes and gravity flows towards adjacent slopes and basins.

6. CONCLUSIONS

This study demonstrates that the most significant export of sediments in oceanic basins surrounding isolated carbonate platforms are driven by the combination of local and regional parameters (e.g. the bathymetry on platform top) and of external forcings (insolation variations triggering climate changes resulting in sea level fluctuations) at glacial terminations. Our findings demonstrate a clear relationship between climate, sea level, and turbiditic accumulations in several carbonate basins during the last four glacial/interglacial cycles. Each one of the case studies shows that the initiation of trends of calci-turbidite and of the onset of aragonite production and basinward transport coincide with abrupt rises of the sea level at glacial terminations. Concerning TII, we demonstrate that the final rise of the sea level between 130 and 136 kyr BP corresponds to a main re-flooding window initiating the carbonate production on top of isolated carbonate platforms from the Bahamas, the Northern Nicaragua Rise and the Gulf of Papua. The analysis of the Walton Basin core demonstrates that the established highstand shedding model for calci-turbidite deposition in the last

glacial/interglacial cycle is also applicable for the previous four 100-kyr cycles. This observation demonstrates that earthquakes did not play a major role as trigger mechanism for calci-turbidites deposition.

7. ACKNOWLEDGMENTS

We are grateful to Captains, Officers, crew members and scientific and technical shipboard parties of the PECTEN and PICASSO cruises on the *R/V Marion Dufresne*. IPEV (Institut Polaire Français Paul-Emile Victor) is acknowledged for his support in recovering high quality cores with *R/V Marion Dufresne*. We are grateful to Mei-Mei E. Tang and Emily Pohlman for lithology and carbonate analyses of core MD03-2532, David Winter (UC Davis) who ran oxygen isotopes analyses and Guaciara Dos Santos (University of California) for AMS radiocarbon dates. Mark Siddall, an anonymous reviewer, and Editor Colin Murray-Wallace are acknowledged for constructive comments and review. This research was supported by the Swiss National Foundation (PBGE2-111250), the National Science Foundation Ocean Sciences (OCE 0305688 and OCE-8715922), and by TOTAL (R62620).

8. REFERENCES CITED

- Alley, R.B., Clark, P.U., Huybrechts, P., Joughin, I., 2005. Ice-sheet and sea-level changes. Science 310, 456-460.
- Alley, R.B., Marotzke, J., Nordhaus, W.D., Overpeck, J.T., Peteet, D.M., Pielke, R.A., Pierrehumbert, R.T., Rhines, P.B., Stocker, T.F., Talley, L.D., Wallace, J.M., 2003. Abrupt climate change. Science 299, 2005-2010.
- Andresen, N., Reijmer, J.J.G., Droxler, A.W., 2003. Timing and distribution of calciturbidites around a deeply submerged carbonate platform in a seismically active setting (Pedro Bank, Northern Nicaragua Rise, Caribbean Sea). International Journal of Earth Sciences 92, 573-592.
- Arden, D.D., 1975. Geology of Jamaica and the Nicaragua Rise, In: Nairn, A.E.M., Stehli,F.G. (Eds.), The Ocean Basins and Margins, Volume 3, The Gulf of Mexico and theCaribbean. Plenum Press, New York, pp. 617-661.
- Atkinson, L.P., Berger, T., Hamilton, P., Waddell, E., Leaman, K., Lee, T.N., 1995. Current-Meter Observations in the Old-Bahama Channel. Journal of Geophysical Research-Oceans 100, 8555-8560.
- Bard, E., Hamelin, B., Fairbanks, R.G., Zindler, A., 1990. Calibration of the C-14 Timescale over the Past 30,000 Years Using Mass-Spectrometric U-Th Ages from Barbados Corals. Nature 345, 405-410.

- Bintanja, R., van de Wal, R.S.W., Oerlemans, J., 2005. Modelled atmospheric temperatures and global sea levels over the past million years. Nature 437, 125-128.
- Boss, S.K., Rasmussen, K.A., 1995. Misuse of Fischer Plots as Sea-Level Curves. Geology 23, 221-224.
- Brunskill, G.J., Woolfe, K.J., Zagorskis, I., 1995. Distribution of riverine sediment chemistry on the shelf, slope and rise of the Gulf of Papua. Geo Mar Lett. 15, 160-165.
- Camoin, G.F., Montaggioni, L.F., Braithwaite, C.J.R., 2004. Late glacial to post glacial sea levels in the Western Indian Ocean. Marine Geology 206, 119-146.
- Carew, J.L., Mylroie, J.E., 1985. Pleistocene and Holocene stratigraphy of San Salvador Island, Bahamas, with reference to marine and terrestrial lithofacies at French Bay, In: Curran, H.A. (Ed.), Pleistocene and Holocene Environments on San Salvador Island, Bahamas. CCFL Bahamian Field Station, Fort Lauderdale, Florida, pp. 11-61.
- Carew, J.L., Mylroie, J.E., 1995. Quaternary Tectonic Stability of the Bahamian Archipelago -Evidence from Fossil Coral-Reefs and Flank Margin Caves. Quaternary Science Reviews 14, 145-153.
- Carson, B.E., Francis, J.M., Leckie, R.M., Droxler, A.W., Dickens, G.R., Jorry, S.J., Bentley, S.J., Peterson, L.C., Opdyke, B.N., 2008. Benthic Foraminiferal response to sea level change in the mixed siliciclastic-carbonate system of southern Ashmore Trough (Gulf of Papua). Journal of Geophysical Research-Earth Surface 113, F01S20.
- Cheng, H., Edwards, R.L., Broecker, W.S., Denton, G.H., Kong, X.G., Wang, Y.J., Zhang, R., Wang, X.F., 2009. Ice Age Terminations. Science 326, 248-252.
- Clark, P.U., Dyke, A.S., Shakun, J.D., Carlson, A.E., Clark, J., Wohlfarth, B., Mitrovica, J.X., Hostetler, S.W., McCabe, A.M., 2009. The Last Glacial Maximum. Science 325, 710-714.
- Clark, P.U., Marshall McCabe, A., Mix, A.C., Weaver, A.J., 2004. Rapid rise of sea level 19,000 years ago and its global implications. Science 304, 1141-1144.
- Cunningham, A.D., 1998. The Neogene Evolution of the Pedro Channel Carbonate System, Northern Nicaragua Rise. Ph.D. Thesis, Rice University, Houston.
- Cutler, K.B., Edwards, R.L., Taylor, F.W., Cheng, H., Adkins, J., Gallup, C.D., Cutler, P.M., Burr, G.S., Bloom, A.L., 2003. Rapid sea-level fall and deep-ocean temperature change since the last interglacial period. Earth and Planetary Science Letters 206, 253-271.
- Daugherty, D.R., Boardman, M.R., Metzler, C.V., 1987. Characteristics and origins of joints and sedimentary dikes of the Bahama Islands. Proceedings of the 3rd Symposium on the Geology of the Bahamas, 45-56.
- Dolan, P., 1972. Genesis and distribution of recent sediments on the Pedro Bank, south of Jamaica. Ph.D. Thesis, University College, London.

- Droxler, A.W., Schlager, W., 1985. Glacial versus interglacial sedimentation rates and turbidite frequency in the Bahamas. Geology 13, 799-802.
- Droxler, A.W., Schlager, W., Whallon, C.C., 1983. Quaternary aragonite cycles and oxygen isotope record in bahamian carbonate ooze. Geology 11, 235-239.
- Dullo, W.C., 1997. Die Plattformhangmorphologie der Pedro Bank in der Karibik. Geol Bl NO-Bayern 47, 303-320.
- Duncan, D.S., Hine, A.C., Droxler, A.W., 1999. Tectonic controls on carbonate sequence formation in an active strike-slip setting: Serranilla Basin, Northern Nicaragua Rise, Western Caribbean Sea. Marine Geology 160, 355-382.
- Dutton, A., Bard, E., Antonioli, F., Esat, T.M., Lambeck, K., McCulloch, M.T., 2009. Phasing and amplitude of sea-level and climate change during the penultimate interglacial. Nature Geoscience 2, 355-359.
- Edwards, R.L., Beck, J.W., Burr, G.S., Donahue, D.J., Chappell, J.M.A., Bloom, A.L., Druffel,
 E.R.M., Taylor, F.W., 1993. A Large Drop in Atmospheric C-14/C-12 and Reduced
 Melting in the Younger Dryas, Documented with Th-230 Ages of Corals. Science 260, 962-968.
- Emiliani, C., 1955. Pleistocene temperatures. Journal of Geology 63, 538-578.
- Esat, T.M., McCulloch, M.T., Chappell, J., Pillans, B., Omura, A., 1999. Rapid fluctuations in sea level recorded at Huon Peninsula during the penultimate deglaciation. Science 283, 197-201.
- Fairbanks, R.G., 1989. A 17,000-Year Glacio-Eustatic Sea-Level Record Influence of Glacial Melting Rates on the Younger Dryas Event and Deep-Ocean Circulation. Nature 342, 637-642.
- Francis, J.M., 2007. Late Quaternary sediment dispersal and accumulation on slopes of the Great Barrier Reef mixed siliciclastic-carbonate depositional system, Gulf of Papua, Papua New Guinea and north Queensland Margin, Australia. Ph.D. Thesis, Rice University, Houston.
- Francis, J.M., Daniell, J.J., Droxler, A.W., Dickens, G.R., Bentley, S.J., Peterson, L.C., Opdyke, B.N., Beaufort, L., 2008. Deep water geomorphology of the mixed siliciclasticcarbonate system, Gulf of Papua. Journal of Geophysical Research-Earth Surface 113, F01S16.
- Gischler, E., 2003. Holocene lagoonal development in the isolated carbonate platforms off Belize. Sedimentary Geology 159, 113-132.
- Gischler, E., Lomando, A.J., Hudson, J.H., Holmes, C.W., 2000. Last interglacial reef growth beneath Belize barrier and isolated platform reefs. Geology 28, 387-390.
- Glaser, K.S., 1991. Late Quaternary periplatform sediments and environments on the Northeastern Nicaragua Rise, Caribbean Sea. Ph.D. Thesis, Rice University, Houston.

- Glaser, K.S., Droxler, A.W., 1991. High production and highstand shedding from deeply submerged carbonate banks, Northern Nicaragua Rise. Journal of Sedimentary Petrology 61, 128-142.
- Glaser, K.S., Droxler, A.W., 1993. Controls and development of Late Quaternary periplatform carbonate stratigraphy in Walton Basin (Northeastern Nicaragua Rise, Caribbean Sea). Paleoceanography 8, 243-274.
- Haak, A.B., Schlager, W., 1989. Compositional Variations in Calciturbidites Due to Sea-Level Fluctuations, Late Quaternary, Bahamas. Geologische Rundschau 78, 477-486.
- Hallock, P., Hine, A.C., Vargo, G.A., Elrod, J.A., Jaap, W.C., 1988. Platforms of the Nicaraguan Rise - Examples of the Sensitivity of Carbonate Sedimentation to Excess Trophic Resources. Geology 16, 1104-1107.
- Hanebuth, T., Stattegger, K., Grootes, P.M., 2000. Rapid flooding of the Sunda Shelf: A lateglacial sea-level record. Science 288, 1033-1035.
- Harris, P.T., Baker, E.K., Cole, A.R., Short, S.A., 1993. A Preliminary-Study of Sedimentation in the Tidally Dominated Fly River Delta, Gulf of Papua. Continental Shelf Research 13, 441-472.
- Hathearn, W.D., 1963. Bathymetry of the Straits of Florida and the Bahamas Islands, 2) Bathymetry of the Tongue of the Ocean, Bahamas. Bulletin of Marine Sciences 13, 365-377.
- Hearty, P.J., Kindler, P., 1993. New Perspectives on Bahamian Geology San-Salvador Island, Bahamas. Journal of Coastal Research 9, 577-594.
- Hine, A.C., Hallock, P., Harris, M.W., Mullins, H.T., Belknap, D.F., Jaap, W.C., 1988.Halimeda Bioherms Along an Open Seaway Miskito Channel, Nicaraguan Rise, SwCaribbean Sea. Coral Reefs 6, 173-178.
- Hine, A.C., Mullins, H.T., 1981. Modern Carbonate Shelf-Slope Boundaries. Aapg Bulletin-American Association of Petroleum Geologists 65, 938-939.
- Holcombe, T.L., Ladd, J.W., Westbrook, G., Edgar, N.T., Bowland, C.L., 1990. Caribbean marine geology; ridges and basins of the plate interior, In: Dengo, G., Case, J.E. (Eds.), The Caribbean Region. Geological Society of America, Boulder, pp. 231-260.
- Holcombe, T.L., Vogt, P.R., Matthews, J.E., Murchison, R.R., 1973. Evidence for sea floor spreading in the Cayman Trough. Earth & Planetary Science Letters 20, 357-371.
- Horsfield, W.T., 1975. Quaternary Vertical Movements in Greater Antilles. Geological Society of America Bulletin 86, 933-938.
- Hughen, K.A., Baillie, M.G.L., Bard, E., Beck, J.W., Bertrand, C.J.H., Blackwell, P.G., Buck,
 C.E., Burr, G.S., Cutler, K.B., Damon, P.E., Edwards, R.L., Fairbanks, R.G., Friedrich,
 M., Guilderson, T.P., Kromer, B., McCormac, G., Manning, S., Ramsey, C.B., Reimer,
 P.J., Reimer, R.W., Remmele, S., Southon, J.R., Stuiver, M., Talamo, S., Taylor, F.W.,

van der Plicht, J., Weyhenmeyer, C.E., 2004. Marine04 Marine Radiocarbon Age Calibration, 0-26 cal kyr BP. Radiocarbon 46, 1059-1086.

- Husseini, S.I., Matthews, R.K., 1972. Distribution of high-magnesium calcite in lime muds of the Great Bahama Bank; diagenetic implications. Journal of Sedimentary Petrology 42, 179-182.
- Jorry, S.J., Droxler, A.W., Mallarino, G., Dickens, G.R., Bentley, S.J., Beaufort, L., Peterson, L.C., Opdyke, B.N., 2008. Bundled turbidite deposition in the central Pandora Trough (Gulf of Papua) since Last Glacial Maximum: Linking sediment nature and accumulation to sea level fluctuations at millennial timescale. Journal of Geophysical Research-Earth Surface 113, F01S19.
- Kinder, T.H., Heburn, G.W., Green, A.W., 1985. Some Aspects of the Caribbean Circulation. Marine Geology 68, 25-52.
- Lambeck, K., Chappell, J., 2001. Sea level change through the last glacial cycle. Science 292, 679-686.
- Lantzsch, H., Roth, S., Reijmer, J.J.G., Kinkel, H., 2007. Sea-level related resedimentation processes on the northern slope of Little Bahama Bank (Middle Pleistocene to Holocene). Sedimentology 54, 1307-1322.
- Lea, D.W., Martin, P.A., Pak, D.K., Spero, H.J., 2002. Reconstructing a 350 ky history of sea level using planktonic Mg/Ca and oxygen isotope records from a Cocos Ridge core. Quaternary Science Reviews 21, 283-293.
- Leaman, K.D., Vertes, P.S., Atkinson, L.P., Lee, T.N., Hamilton, P., Waddell, E., 1995. Transport, Potential Vorticity, and Current Temperature Structure across Northwest Providence and Santaren Channels and the Florida Current Off Cay-Sal Bank. Journal of Geophysical Research-Oceans 100, 8561-8569.
- Lebreiro, S.M., Voelker, A.H.L., Vizcaino, A., Abrantes, F.G., Alt-Epping, U., Jung, S., Thouveny, N., Gracia, E., 2009. Sediment instability on the Portuguese continental margin under abrupt glacial climate changes (last 60 kyr). Quaternary Science Reviews 28, 3211-3223.
- Leroy, S., deLepinay, B.M., Mauffret, A., Pubellier, M., 1996. Structural and tectonic evolution of the eastern Cayman Trough (Caribbean sea) from seismic reflection data. Aapg Bulletin-American Association of Petroleum Geologists 80, 222-247.
- Lisiecki, L.E., Raymo, M.E., 2005. A Pliocene-Pleistocene stack of 57 globally distributed benthic delta O-18 records. Paleoceanography 20, -.
- MacKinnon, L., Jones, B., 2001. Sedimentological evolution of North Sound, Grand Cayman
 A freshwater to marine carbonate succession driven by Holocene sea-level rise.
 Journal of Sedimentary Research 71, 568-580.

- Malone, M.J., Slowey, N.C., Henderson, G.M., 2001. Early diagenesis of shallow-water periplatform carbonate sediments, leeward margin, Great Bahama Bank (Ocean Drilling Program Leg 166). Geological Society of America Bulletin 113, 881-894.
- Mann, P., Burke, K., 1990. Transverse Intraarc Rifting Paleogene Wagwater Belt, Jamaica. Marine and Petroleum Geology 7, 410-&.
- Milliman, J.D., 1974. Marine carbonates. Springer Verlag, Berlin, Heidelberg, New York.
- Milliman, J.D., 1995. Sediment discharge to the ocean from small mountainous rivers: The New Guinea example. Geo-Marine Letters 15, 127-133.
- Milliman, J.D., Freile, D., Steinen, R.P., Wilber, R.J., 1993. Great Bahama Bank Aragonitic Muds - Mostly Inorganically Precipitated, Mostly Exported. Journal of Sedimentary Petrology 63, 589-595.
- Muhammad, Z., Bentley, S.J., Febo, L.A., Droxler, A.W., Dickens, G.R., Peterson, L.C., Opdyke, B.N., 2008. Excess Pb-210 inventories and fluxes along the continental slope and basins of the Gulf of Papua. Journal of Geophysical Research-Earth Surface 113, F01S17.
- Mullins, H.T., Heath, K.C., Vanburen, H.M., Newton, C.R., 1984. Anatomy of a Modern Open-Ocean Carbonate Slope - Northern Little Bahama Bank. Sedimentology 31, 141-168.
- Mutti, M., Droxler, A.W., Cunningham, A.D., 2005. Evolution of the Northern Nicaragua Rise during the Oligocene-Miocene: Drowning by environmental factors. Sedimentary Geology 175, 237-258.
- Perfit, M.R., Heezen, B.C., 1978. Geology and Evolution of Cayman Trench. Geological Society of America Bulletin 89, 1155-1174.
- Pickard, G.L., Donguy, J.R., Henin, C., Rougerie, R., 1977. A review of the physical oceanography of the Great Barrier Reef and Western Coral Sea. Aust. Inst. of Mar. Sci., Cape Ferguson.
- Pierau, R., Hanebuth, T.J.J., Krastel, S., Henrich, R., 2009. Late Quaternary climatic events and sea-level changes recorded by turbidite activity, Dakar Canyon, NW Africa. Quaternary Research 73, 385-392.
- Pindell, J.L., Barrett, S.F., 1990. Geological evolution of the Caribbean region: a plate tectonic perspective, In: Dengo, G., Case, J.E. (Eds.), The Caribbean Region. Geological Society of America, Boulder, pp. 405-432.
- Purdy, E.G., 1963. Recent calcium carbonate facies of the Great Bahama Bank. 1. Petrography and reaction groups. Journal of Geology 71, 334-355.
- Purdy, E.G., 1974. Reef configurations, cause and effect, In: Laporte, L.F. (Ed.), Reefs in Time and Space. SEPM Special Publication, Tulsa, pp. 9-76.

- Reijmer, J.J., Swart, P.K., Bauch, T., Otto, R., Reuning, L., Roth, S., Zechel, S., 2009. A reevaluation of facies variations on Great Bahama Bank 1: New Facies Maps of Western Great Bahama Bank, In: Swart, P.K., Eberli, G.P., McKenzie, J.A. (Eds.), Perspectives in Sedimentary Geology: A Tribute to the Career of Robert Nathan Ginsburg. International Association of Sedimentologists Special Publication pp. 29-46.
- Reijmer, J.J.G., Andresen, N., 2007. Mineralogy and grain size variations along two carbonate margin-to-basin transects (Pedro Bank, Northern Nicaragua Rise). Sedimentary Geology 198, 327-350.
- Reimer, P.J., Reimer, R.W., 2001. A marine reservoir correction database and on-line interface. Radiocarbon 43, 461-463.
- Roberts, H.H., Murray, S.P., 1983. Controls on reef development and the terrigeneouscarbonate interface on a shallow shelf, Nicaragua (Central America). Coral Reefs 2, 71-80.
- Rohling, E.J., Grant, K., Bolshaw, M., Roberts, A.P., Siddall, M., Hemleben, C., Kucera, M., 2009. Antarctic temperature and global sea level closely coupled over the past five glacial cycles. Nature Geoscience 2, 500-504.
- Rohling, E.J., Grant, K., Hemleben, C., Siddall, M., Hoogakker, B.A.A., Bolshaw, M., Kucera,M., 2008. High rates of sea-level rise during the last interglacial period. Nature Geoscience 1, 38-42.
- Rosencrantz, E., Ross, M.I., Sclater, J.G., 1988. Age and Spreading History of the Cayman Trough as Determined from Depth, Heat-Flow, and Magnetic-Anomalies. Journal of Geophysical Research-Solid Earth and Planets 93, 2141-2157.
- Rosencrantz, E., Sclater, J.G., 1986. Depth and Age in the Cayman Trough. Earth and Planetary Science Letters 79, 133-144.
- Schlager, W., Reijmer, J.J.G., Droxler, A.W., 1994. Highstand shedding of carbonate platforms. Journal of Sedimentary Research 64, 270-281.
- Schmitz, W.J., Richardson, P.L., 1991. On the Sources of the Florida Current. Deep-Sea Research Part a-Oceanographic Research Papers 38, S379-S409.
- Sepulcre, S., Tachikawa, K., Vidal, L., Thouveny, N., Bard, E., 2009. Preservation state of metastable magnesian calcite in periplatform sediments from the Caribbean Sea over the last million years. Geochemistry Geophysics Geosystems 10, -.
- Shackleton, N.J., Opdyke, N.D., 1977. Oxygen Isotope and Paleomagnetic Evidence for Early Northern Hemisphere Glaciation. Nature 270, 216-219.
- Siddall, M., Bard, E., Rohling, E.J., Hemleben, C., 2006. Sea-level reversal during Termination II. Geology 34, 817-820.

- Siddall, M., Rohling, E.J., Almogi-Labin, A., Hemleben, C., Meischner, D., Schmelzer, I., Smeed, D.A., 2003. Sea-level fluctuations during the last glacial cycle. Nature 423, 853-858.
- Skene, K.I., Piper, D.J.W., 2003. Late Quaternary stratigraphy of Laurentian Fan: a record of events off the eastern Canadian continental margin during the last deglacial period. Quaternary International 99, 135-152.
- Slingerland, R., Selover, R.W., Ogston, A.S., Keen, T.R., Driscoll, N.W., Milliman, J.D., 2008. Building the Holocene clinothem in the Gulf of Papua: An ocean circulation study. Journal of Geophysical Research-Earth Surface 113, F01S14.
- Slowey, N.C., Wilber, R.J., Haddad, G.A., Henderson, G.M., 2002. Glacial-to-Holocene sedimentation on the western slope of Great Bahama Bank. Marine Geology 185, 165-176.
- Stuiver, M., Reimer, P.J., 1993. Extended ¹⁴C data base and revised CALIB radiocarbon calibration program. Radiocarbon 35, 215-230.
- Stuiver, M., Reimer, P.J., Reimer, R.W., 2005. CALIB 5.0. WWW program and documentation.
- Tcherepanov, E.N., Droxler, A.W., Lapointe, P., Mohn, K., 2008. Carbonate seismic stratigraphy of the Gulf of Papua mixed depositional system: Neogene stratigraphic signature and eustatic control. Basin Research 20, 185-209.
- Thierstein, H.R., Geitzenauer, K.R., Molfino, B., 1977. Global Synchroneity of Late Quaternary Coccolith Datum Levels - Validation by Oxygen Isotopes. Geology 5, 400-404.
- Thompson, P.R., Be, A.W.H., Duplessy, J.C., Shackleton, N.J., 1979. Disappearance of Pink-Pigmented Globigerinoides-Ruber at 120,000-Yr Bp in the Indian and Pacific Oceans. Nature 280, 554-558.
- Thompson, W.G., Goldstein, S.L., 2005. Open-system coral ages reveal persistent suborbital sea-level cycles. Science 308, 401-404.
- Thompson, W.G., Goldstein, S.L., 2006. A radiometric calibration of the SPECMAP timescale. Quaternary Science Reviews 25, 3207-3215.
- Toucanne, S., Zaragosi, S., Bourillet, J.F., Naughton, F., Cremer, M., Eynaud, F., Dennielou,
 B., 2008. Activity of the turbidite levees of the Celtic-Armorican margin (Bay of Biscay)
 during the last 30,000 years: Imprints of the last European deglaciation and Heinrich
 events. Marine Geology 247, 84-103.
- Triffleman, N.J., 1989. Morphology, sediments and depositional environments of a partially drowned carbonate platform: Serranilla Bank Southwest Carribbean Sea. M.S. Thesis, Univ. of South Florida, Tampa.

- Triffleman, N.J., Hallock, P., Hine, A.C., 1992. Morphology, Sediments, and Depositional-Environments of a Small Carbonate Platform - Serranilla Bank, Nicaraguan Rise, Southwest Caribbean Sea. Journal of Sedimentary Petrology 62, 591-606.
- Wajsowicz, R.C., 2002. A modified Sverdrup model of the Atlantic and Caribbean circulation. Journal of Physical Oceanography 32, 973-993.
- Walker, L.N., Mylroie, J.E., Walker, A.D., Mylroie, J.R., 2008. The Caves of Abaco Island, Bahamas: Keys to Geologic Timelines. Journal of Cave and Karst Studies 70, 108-119.
- Walsh, J.P., Nittrouer, C.A., 2003. Contrasting styles of off-shelf sediment accumulation in New Guinea. Marine Geology 196, 105-125.
- Weaver, A.J., Saenko, O.A., Clark, P.U., Mitrovica, J.X., 2003. Meltwater pulse 1A from Antarctica as a trigger of the bolling-allerod warm interval. Science 299, 1709-1713.Webster, J., 2006.
- Wilber, R.J., Milliman, J.D., Halley, R.B., 1990. Accumulation of Bank-Top Sediment on the Western Slope of Great Bahama Bank - Rapid Progradation of a Carbonate Megabank. Geology 18, 970-974.
- Wilson, P.A., Roberts, H.H., 1995. Density Cascading Off-Shelf Sediment Transport, Evidence and Implications, Bahama Banks. Journal of Sedimentary Research Section a-Sedimentary Petrology and Processes 65, 45-56.
- Wolanski, E., Norro, A., King, B., 1995. Water Circulation in the Gulf of Papua. Continental Shelf Research 15, 185-212.
- Wust, G., 1964. Stratification and circulation in the Antillian-Caribbean Basins. Columbia Univ. Press, New York.
- Wyrtki, K., 1962. The subsurface water masses in the western South Pacific Ocean. Australian Journal of Freshwater Research 13, 18-47.
- Yokoyama, Y., Lambeck, K., De Deckker, P., Johnston, P., Fifield, I.K., 2000. Timing of the Last Glacial Maximum from observed sea-level minima. Nature 406, 413-416.
- Zans, V.A., 1958. The Pedro Cays and Pedro Bank: report of survey of the Cay (1955-1957). Geological Survey of Jamaica, p. 57.

9. TABLE AND FIGURE LEGENDS

Cores	Basin	Latitude °S	Longitude °N	Water Depth (m)	Length (m)
MD05-2949	Ashmore Trough	10,0407	144,1582	657	36,6
MD05-2940	Pandora Trough	9,7937	145,7248	1769	8,8
CH0288-035	Walton Basin	17,8377	78,3939	1642	6
CH0288-108	Walton Basin	17,8619	78,8005	1230	6,2
MD03-2632	Walton Basin	17.8528	78.8107	1230	19
P7102-14	Tongue of the Ocean	23.4020	76.5010	1330	7,2

Table 1: Location, bathymetry and length of the studied cores.

0	Depth	•• • • •	Laboratory	¹⁴ C age	Calendar Age	B
Core	cmbsf	Material	number	(yrs BP)	(cal yrs BP)	Data origin
MD05-2949	10	G. ruber & G. sacculifer	UCIAMS-31888	1,685 +/- 15	1,283	This study
MD05-2949	140	G. ruber & G. sacculifer	UCIAMS-31889	7,930 +/- 25	8,392	This study
MD05-2949	200	G. ruber & G. sacculifer	UCIAMS-31890	10,980 +/- 45	12,902	This study
MD05-2949	260	G. ruber & G. sacculifer	UCIAMS-28040	23,080 +/- 120	27,232	This study
MD05-2949	330	G. ruber & G. sacculifer	UCIAMS-28041	34,090 +/- 470	38,752	This study
MD05-2940	101	G. ruber & G. sacculifer	UCIAMS-23909	9,812 +/- 20	11,226	Jorry <i>et al.</i> , 2008
MD05-2940	181	G. ruber & G. sacculifer	UCIAMS-23910	11,812 +/- 40	13,724	Jorry <i>et al.</i> , 2008
MD05-2940	321	G. ruber & G. sacculifer	UCIAMS-23911	13,022 +/- 40	15,439	Jorry <i>et al.</i> , 2008
MD05-2940	421	G. ruber & G. sacculifer	UCIAMS-23912	15,077 +/- 45	18,436	Jorry <i>et al.</i> , 2008
MD05-2940	701	G. ruber & G. sacculifer	UCIAMS-28042	18,722 +/- 60	22,349	Jorry <i>et al.</i> , 2008
CH0288-035	21	G. sacculifer	CAMS-18501	3975 +/- 15	3,871	This study
P7102-14	47,5	G. ruber	BETA-163248	5,730 +/- 20	5,647	Droxler, 1984
P7102-14	78	G. ruber	BETA-163248	11,430 +/- 50	12,414	Droxler, 1984

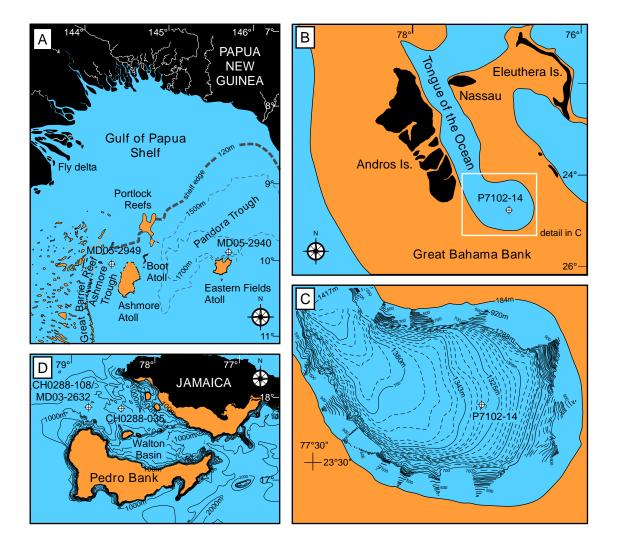
Table 2: Radiocarbon dates from cores MD05-2949, MD05-2940, CH0288-035, and P7102-14.

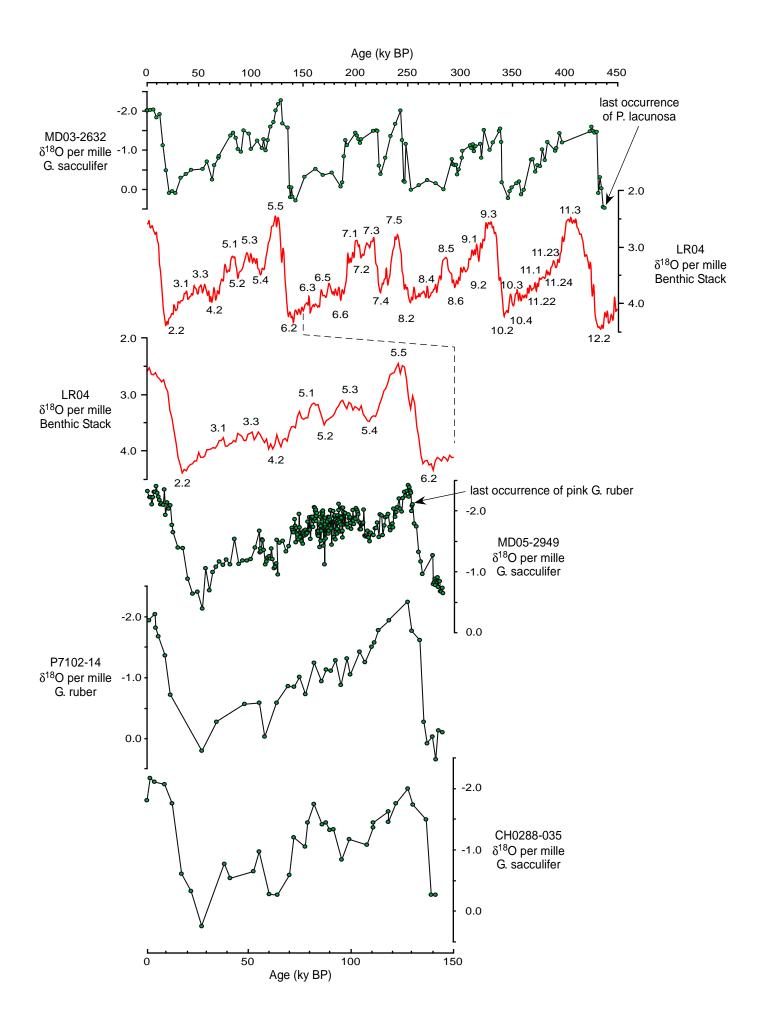
- Figure 1: Modern physiography of the studied isolated carbonate platforms and their surrounding basins, with location of cores. The highest carbonate productive zones are illustrated in orange. All these maps are drawn at the same scale (except detail in B). A: Eastern Fields Reef and Pandora Trough, Ashmore Reef and Ashmore Trough, Gulf of Papua. B: Cul de Sac of the Tongue of the Ocean and Great Bahama Bank. C: Detail bathymetry of the Cul de Sac of the Tongue of Ocean. Bathymetry after Hathearn (1963). D: Pedro Bank and Walton Basin, Northern Nicaragua Rise. Bathymetry after Glaser and Droxler (1991).
- Figure 2: Core chronostratigraphy. A: δ¹⁸O stratigraphy of core Ch0288-108/MD03-2632,
 Walton Basin. B: LR04 δ¹⁸O benthic stack from Lisiecki and Raymo (2005). C: LR04

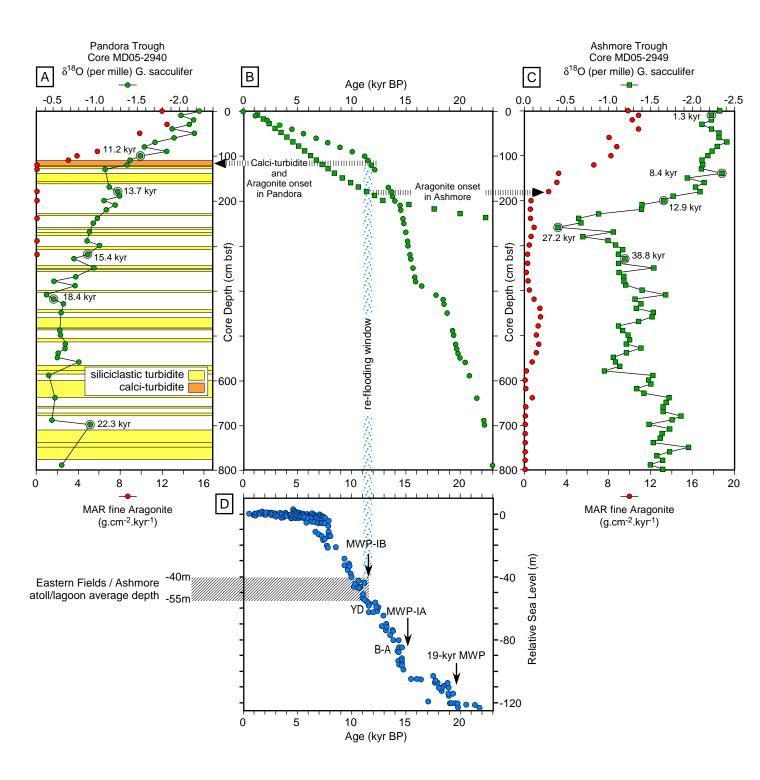
 $δ^{18}$ O benthic stack between 0 and 150 kyr BP. D: $δ^{18}$ O stratigraphy of core MD05-2949, Ashmore Trough. E: $δ^{18}$ O stratigraphy of core P7102-14, Tongue of the Ocean. F: $δ^{18}$ O stratigraphy of core CH0288-035, Walton Basin.

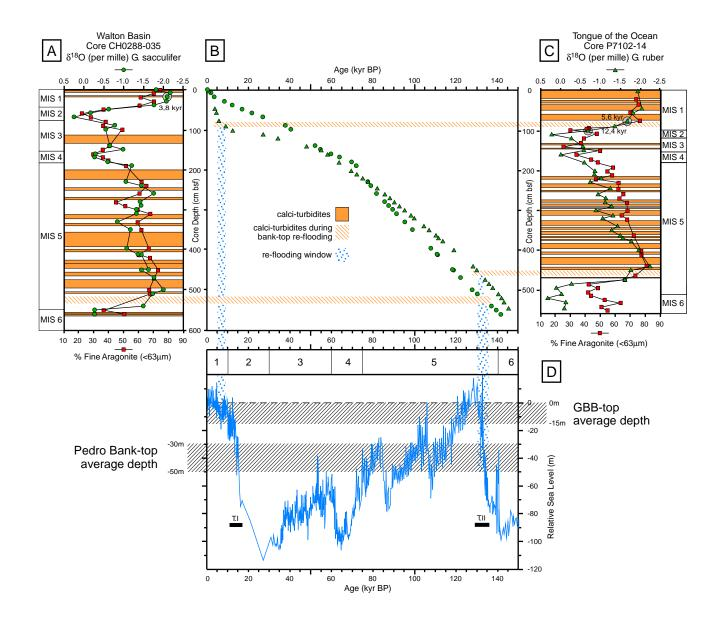
- Figure 3: Timing of turbidite deposition and aragonite onset in Pandora and Ashmore Troughs (Gulf of Papua) during TI. A: δ^{18} O measurements, fine (<63µm) aragonite MAR and turbidite frequency in core MD05-2940 (after Jorry et al., 2008). B: Age-depth model of core MD05-2940 and MD05-2949 showing the occurrence of a calci-turbidite in Pandora Trough and the onset of aragonite in both Pandora and Ashmore Trough, phasing Meltwater pulse IB. C: δ^{18} O measurements and fine (<63µm) aragonite MAR at core MD05-2949 (fine aragonite MAR is adapted from Francis (2007)). D: Relative sealevel records from far-field sites (after Alley et al., 2005) and location of Eastern Fields/Ashmore atoll/lagoon average depth. B-A is the Bølling-Allerød warming, YD is the Younger Dryas cold period, and MWP are the Meltwater pulses occurring during TI.
- Figure 4: Timing of turbidite deposition in deep basins surrounding isolated carbonate banktops from the Bahamas and the Northern Nicaragua Rise at TI and TII. A: Planktonic oxygen isotopes (Glaser, 1991), aragonite content and turbidite occurrence at core CH0288-035 in the Walton Basin (Northern Nicaragua Rise); B: Age-depth model of core CH0288-035 and P7102-14; C: Planktonic oxygen isotopes, aragonite content (Droxler and Schlager, 1985) and turbidite occurrence at core P7102-14, Cul de Sac of the Tongue of the Ocean (Bahamas); D: Red Sea sea level curve from core GeoTü-KL11 (data from Siddall et al., 2003; Siddall et al., 2006; Rohling et al., 2008; Rohling et al., 2009). Hatches represent the average depth of bank-tops (Pedro Bank and Great Bahama Bank [GBB]).
- Figure 5: Synchronism of the aragonite onset in Ashmore Trough with the re-flooding of Ashmore Reef at TII. A: δ¹⁸O measurements and fine (<63µm) aragonite MAR in core MD05-2949 over the last glacial cycle (fine aragonite MAR is adapted from Francis (2007)). The black line represents the 5-point running mean of MD05-2949 δ¹⁸O curve.
 B: δ¹⁸O and fine aragonite MAR in core MD05-2949 between 110 and 145 kyr BP. C: Red Sea sea level reconstruction between 110 and 145 kyr BP of core GeoTü-KL11 (Siddall et al., 2003; Siddall et al., 2006). Hatches represent the average depth of Ashmore atoll/lagoon. MWP are the Meltwater pulses occurring at TII (according to Esat et al.(1999)).

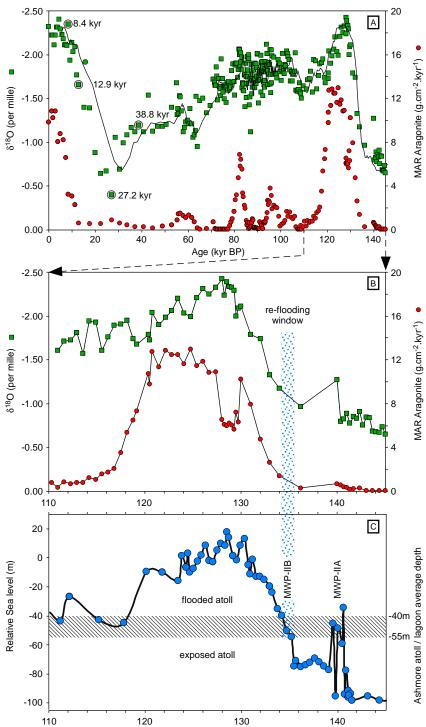
Figure 6: Timing of calci-turbidite deposition in Walton Basin throughout the last four glacial Terminations. A: Planktonic oxygen isotopes and calci-turbidite occurrence in cores CH0288-108 (Glaser, 1991) and MD03-2632; B: Age-depth model of cores CH0288-108 and MD03-2632; C: Red Sea sea level curve of core GeoTü-KL09 (Rohling et al., 2009). The timing of TII, TIII, TIIIA, and TIV refers to Cheng et al. (2009).



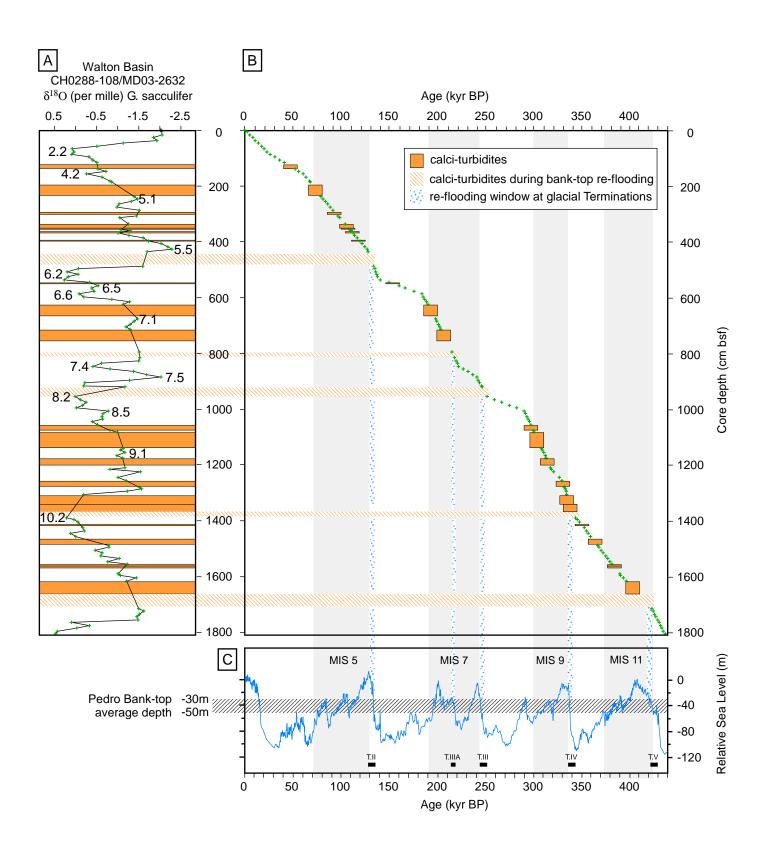








130 Age (kyr BP)



10. APPENDIX

Core	Depth (cmbsf)	δ ¹⁸ Ο	MAR Aragonite (g.cm ⁻² .kyr ⁻¹)	Calendar Age (cal yrs BP)
MD05-2940	0	-2,24	11,99	0
MD05-2940	10	-2,02	_	1,12
MD05-2940	20	-2,17	_	2,24
MD05-2940	30	-2,12	12,43	3,36
MD05-2940	40	-1,92	12,40	4,48
MD05-2940	50	-2,18	9,79	5,6
MD05-2940	60	-1,94	0,10	6,72
MD05-2940	70	-1,71		7,84
MD05-2940	80	-1,59		8,96
MD05-2940	90	-1,85	5,82	10,08
MD05-2940	100	-1,54	3,87	11,2
MD05-2940	110			
MD05-2940	120	-1,41	3,02 0	11,51
MD05-2940		-1,38	0	11,82
MD05-2940	130	-1,12 -1,17	0	12,14
MD05-2940		,	-	13,39
MD05-2940	180	-1,27	0	13,70
MD05-2940	190	-1,29	-	13,80
MD05-2940	200	-1,11	0	14,00
MD05-2940	210	-1,24	-	14,50
MD05-2940 MD05-2940	220	-1,13	-	14,58
MD05-2940 MD05-2940	240	-1,03	0	14,75
MD05-2940 MD05-2940	250	-0,98	-	14,83
	270	-0,93	-	14,99
MD05-2940	290	-0,90	0	15,15
MD05-2940	300	-1,05	-	15,24
MD05-2940	320	-0,91	0	15,40
MD05-2940	330	-0,75	-	15,48
MD05-2940	350	-0,99	-	15,65
MD05-2940	370	-0,77	-	15,81
MD05-2940	380	-0,51	-	15,90
MD05-2940	390	-0,76	-	16,52
MD05-2940	410	-0,42	-	17,77
MD05-2940	420	-0,51	-	18,40
MD05-2940	430	-0,62	-	18,52
MD05-2940	450	-0,59	-	18,76
MD05-2940	490	-0,58	_	19,25
MD05-2940	500	-0,59	_	19,37
MD05-2940	520	-0,66	-	19,61
MD05-2940	530	-0,64	-	19,74
MD05-2940	540	-0,56	-	19,86
MD05-2940	550	-0,55	-	19,98
MD05-2940	560	-0,80	_	20,50
MD05-2940	590	-0,45	-	20,89
MD05-2940	640	-0,52	-	21,53

MD05-2940	690	-0,49	_	22,17
MD05-2940	700	-0,94	-	22,30
MD05-2940	790	-0,60	_	23,00
MD05-2949	0	-2,32	9,81	0,0
MD05-2949	10	-2,22	10,83	1,3
MD05-2949	20	-2,22	10,20	1,8
MD05-2949	30	-2,11	_	2,4
MD05-2949	40	-2,22	10,87	2,9
MD05-2949	50	-2,31	_	3,5
MD05-2949	60	-2,31	8,06	4,0
MD05-2949	70	-2,40	_	4,6
MD05-2949	80	-2,29	8,78	5,1
MD05-2949	90	-2,23	_	5,7
MD05-2949	100	-2,18	8,24	6,2
MD05-2949	110	-2,11	_	6,8
MD05-2949	120	-2,12	6,59	7,3
MD05-2949	130	-2,10	_	7,9
MD05-2949	140	-2,35	3,25	8,4
MD05-2949	150	-1,93	_	9,2
MD05-2949	160	-2,13	3,05	9,9
MD05-2949	170	-2,03		10,7
MD05-2949	180	-2,09	2,29	11,4
MD05-2949	190	-1,77	_	12,2
MD05-2949	200	-1,65	0,61	12,9
MD05-2949	210	-1,40	_	15,3
MD05-2949	220	-1,39	0,57	17,7
MD05-2949	230	-0,88	_	20,1
MD05-2949	240	-0,64	0,58	22,4
MD05-2949	250	-0,67	_	24,8
MD05-2949	260	-0,39	0,92	27,2
MD05-2949	270	-1,05	_	28,9
MD05-2949	280	-0,69	0,63	30,5
MD05-2949	290	-0,99	_	32,2
MD05-2949	300	-1,08	0,44	33,8
MD05-2949	310	-1,17	-	35,5
MD05-2949	320	-1,12	0,30	37,1
MD05-2949	330	-1,19	-	38,8
MD05-2949	340	-1,12	0,29	40,8
MD05-2949	350	-1,53	_	42,9
MD05-2949	360	-1,13	0,18	44,9
MD05-2949	370	-1,18	_	46,9
MD05-2949	380	-1,18	0,32	48,9
MD05-2949	389	-1,20	-	50,7
MD05-2949	400	-1,40	0,42	53,0
MD05-2949	410	-1,67	-	55,0
MD05-2949	420	-1,31	0,89	55,3
MD05-2949	430	-1,38	-	55,7
MD05-2949	440	-1,33	1,48	56,0

MD05-2949	450	-1,53	-	56,3
MD05-2949	460	-1,51	1,52	56,7
MD05-2949	470	-1,35	_	57,3
MD05-2949	480	-1,12	1,28	57,9
MD05-2949	490	-1,17	_	58,5
MD05-2949	500	-1,23	1,12	59,1
MD05-2949	510	-1,25	_	59,7
MD05-2949	520	-1,21	1,33	60,4
MD05-2949	530	-1,38	_	61,0
MD05-2949	540	-1,21	1,14	61,6
MD05-2949	550	-1,06	_	62,2
MD05-2949	560	-1,08	0,75	62,8
MD05-2949	570	-1,13		63,4
MD05-2949	580	-0,95	0,16	64,0
MD05-2949	590	-1,52	_	63,5
MD05-2949	600	-1,47	0,07	65,0
MD05-2949	610	-1,50	_	66,5
MD05-2949	620	-1,33	0,09	68,0
MD05-2949	630	-1,42	_	69,5
MD05-2949	640	-1,72	0,75	71,0
MD05-2949	650	-1,68	_	71,3
MD05-2949	660	-1,65	0,09	71,6
MD05-2949	670	-1,65	_	71,9
MD05-2949	680	-1,86	0,04	72,3
MD05-2949	690	-1,75	_	72,6
MD05-2949	700	-1,48	0,05	72,9
MD05-2949	710	-1,72	_	73,2
MD05-2949	720	-1,64	0,04	73,5
MD05-2949	730	-1,61	_	73,8
MD05-2949	740	-1,53	0,05	74,1
MD05-2949	750	-1,95	_	74,5
MD05-2949	760	-1,73	0,05	74,8
MD05-2949	770	-1,57	_	75,1
MD05-2949	780	-1,64	0,05	75,4
MD05-2949	790	-1,50	_	75,7
MD05-2949	800	-1,64	0,06	76,0
MD05-2949	810	-1,46	_	76,3
MD05-2949	820	-1,63	0,07	76,7
MD05-2949	830	-1,68	_	77,0
MD05-2949	840	-1,59	0,07	77,3
MD05-2949	850	-1,69	_	77,6
MD05-2949	860	-1,61	0,38	77,9
MD05-2949	870	-1,65	-	78,2
MD05-2949	880	-1,63	0,72	78,5
MD05-2949	890	-1,82	_	78,9
MD05-2949	900	-1,68	0,99	79,2
MD05-2949	910	-1,89	-	79,5
MD05-2949	920	-1,69	1,70	79,8

MD05-2949	930	-1,54	-	80,1
MD05-2949	940	-1,88	2,72	80,4
MD05-2949	950	-1,90	-	80,7
MD05-2949	960	-1,90	3,17	81,1
MD05-2949	970	-1,74	_	81,4
MD05-2949	980	-1,83	4,74	81,7
MD05-2949	990	-2,06	-	82,0
MD05-2949	1000	-2,05	6,88	82,2
MD05-2949	1010	-2,00	-	82,4
MD05-2949	1020	-1,86	5,82	82,5
MD05-2949	1030	-2,02	_	82,7
MD05-2949	1040	-1,91	6,40	82,9
MD05-2949	1050	-1,83	_	83,1
MD05-2949	1060	-1,97	5,52	83,2
MD05-2949	1070	-1,62	_	83,4
MD05-2949	1080	-1,67	3,36	83,6
MD05-2949	1090	-1,60	-	83,8
MD05-2949	1100	-1,66	3,04	84,0
MD05-2949	1110	-1,59	-	84,1
MD05-2949	1120	-1,77	2,21	84,3
MD05-2949	1130	-1,40	-	84,5
MD05-2949	1140	-1,77	1,97	84,7
MD05-2949	1150	-1,90	_	84,9
MD05-2949	1160	-1,75	0,84	85,0
MD05-2949	1170	-1,51	_	85,2
MD05-2949	1180	-1,67	0,44	85,4
MD05-2949	1190	-1,82	-	85,6
MD05-2949	1200	-1,98	0,66	85,7
MD05-2949	1210	-1,93	_	85,9
MD05-2949	1220	-1,96	0,14	86,1
MD05-2949	1230	-2,00	_	86,3
MD05-2949	1240	-1,43	0,66	86,5
MD05-2949	1250	-1,51	_	86,6
MD05-2949	1260	-1,72	0,22	86,8
MD05-2949	1270	-1,12	-	87,0
MD05-2949	1280	-1,89	0,32	87,2
MD05-2949	1290	-1,77	-	87,3
MD05-2949	1300	-1,55	0,67	87,5
MD05-2949	1310	-1,73	-	87,6
MD05-2949	1320	-1,63	1,03	87,8
MD05-2949	1330	-1,70	-	87,9
MD05-2949	1340	-1,82	0,92	88,1
MD05-2949	1350	-1,70	-	88,2
MD05-2949	1360	-1,82	0,21	88,4
MD05-2949	1370	-1,64	-	88,5
MD05-2949	1380	-1,71	0,18	88,7
MD05-2949	1390	-1,62	-	88,8
MD05-2949	1400	-1,90	0,20	89,0

MD05-2949	1410	-1,68	_	89,1
MD05-2949	1420	-1,67	0,15	89,3
MD05-2949	1430	-1,89	_	89,4
MD05-2949	1440	-1,85	0,14	89,6
MD05-2949	1450	-1,76	_	89,7
MD05-2949	1460	-2,01	0,13	89,9
MD05-2949	1470	-2,01	_	90,0
MD05-2949	1480	-1,71	0,10	90,2
MD05-2949	1490	-1,71	_	90,3
MD05-2949	1500	-1,44	0,10	90,5
MD05-2949	1510	-1,77	_	90,6
MD05-2949	1520	-1,79	0,11	90,8
MD05-2949	1530	-1,79	_	90,9
MD05-2949	1540	-1,82	0,72	91,1
MD05-2949	1550	-1,80	_	91,2
MD05-2949	1560	-1,99	0,58	91,4
MD05-2949	1570	-1,57	_	91,5
MD05-2949	1580	-1,82	0,40	91,7
MD05-2949	1590	-1,91	_	91,8
MD05-2949	1600	-1,92	0,10	92,0
MD05-2949	1610	-1,82	_	92,1
MD05-2949	1620	-1,86	0,14	92,3
MD05-2949	1630	-1,53	_	92,4
MD05-2949	1640	-1,69	0,65	92,6
MD05-2949	1650	-1,65	_	92,7
MD05-2949	1660	-1,81	0,75	92,9
MD05-2949	1670	-1,70	_	93,0
MD05-2949	1680	-1,63	0,61	93,2
MD05-2949	1690	-1,83	_	93,3
MD05-2949	1700	-1,92	0,75	93,5
MD05-2949	1710	-1,80	_	93,6
MD05-2949	1720	-1,88	1,07	93,8
MD05-2949	1730	-2,11	_	93,9
MD05-2949	1740	-2,01	1,56	94,1
MD05-2949	1750	-1,87	_	94,2
MD05-2949	1760	-1,66	2,70	94,4
MD05-2949	1770	-1,82	_	94,5
MD05-2949	1780	-1,89	2,28	94,7
MD05-2949	1790	-1,91	-	94,8
MD05-2949	1800	-1,77	2,64	95,0
MD05-2949	1810	-1,89	-	95,1
MD05-2949	1820	-1,89	2,54	95,3
MD05-2949	1830	-1,66	-	95,4
MD05-2949	1840	-2,05	3,82	95,6
MD05-2949	1850	-1,56	-	95,7
MD05-2949	1860	-1,67	3,12	95,9
MD05-2949	1870	-2,05	-	96,0
MD05-2949	1880	-1,98	1,90	96,3

MD05-2949	1890	-1,77	-	96,7
MD05-2949	1900	-1,97	2,21	97,0
MD05-2949	1910	-1,79	_	97,4
MD05-2949	1920	-1,78	2,04	97,7
MD05-2949	1930	-1,78	_	98,1
MD05-2949	1940	-1,73	2,03	98,4
MD05-2949	1950	-1,94	_	98,7
MD05-2949	1960	-1,88	1,20	99,1
MD05-2949	1970	-1,90	_	99,4
MD05-2949	1980	-1,80	0,36	99,8
MD05-2949	1990	-1,71	_	100,1
MD05-2949	2000	-1,85	0,49	100,4
MD05-2949	2010	-2,01	_	100,8
MD05-2949	2020	-1,84	0,62	101,1
MD05-2949	2030	-1,78	_	101,5
MD05-2949	2040	-1,89	0,82	101,8
MD05-2949	2050	-1,87	_	102,2
MD05-2949	2060	-2,04	1,67	102,5
MD05-2949	2070	-2,01	_	102,8
MD05-2949	2080	-1,98	1,25	103,2
MD05-2949	2090	-1,94	_	103,5
MD05-2949	2100	-1,83	1,60	103,9
MD05-2949	2110	-1,70	_	104,2
MD05-2949	2120	-1,80	1,14	104,6
MD05-2949	2130	-1,70	-	104,9
MD05-2949	2140	-1,77	0,99	105,2
MD05-2949	2150	-1,79	-	105,6
MD05-2949	2160	-1,81	1,25	105,9
MD05-2949	2170	-2,02	-	106,3
MD05-2949	2180	-1,59	0,28	106,6
MD05-2949	2190	-1,59	-	106,9
MD05-2949	2200	-1,58	0,06	107,3
MD05-2949	2210	-1,60	0,06	107,6
MD05-2949	2220	-1,67	0,06	108,0
MD05-2949	2230	-1,57	0,07	108,3
MD05-2949	2240	-1,56	0,42	108,7
MD05-2949	2250	-1,50	0,04	109,0
MD05-2949	2260	-1,64	0,26	109,7
MD05-2949	2270	_	0,79	110,3
MD05-2949	2280	-1,60	0,35	111,0
MD05-2949	2290	-1,71	0,83	111,6
MD05-2949	2300	-1,72	0,68	112,3
MD05-2949	2310	-1,81	0,80	112,9
MD05-2949	2320	-1,57	0,78	113,6
MD05-2949	2330	-1,94	1,24	114,2
MD05-2949	2340	-1,93	1,04	114,9
MD05-2949	2350	-1,60	1,59	115,5
MD05-2949	2360	-1,76	1,71	116,2

MD05-2949	2370	-1,89	2,08	116,8
MD05-2949	2380	-1,91	3,54	117,5
MD05-2949	2390	-1,95	5,36	118,1
MD05-2949	2400	-1,74	6,50	118,8
MD05-2949	2406	-1,68	7,33	119,2
MD05-2949	2424	-1,79	10,73	120,4
MD05-2949	2426	-1,73	9,77	120,5
MD05-2949	2430	-2,04	12,74	120,8
MD05-2949	2441	-1,90	11,34	121,5
MD05-2949	2451	-1,98	12,83	122,1
MD05-2949	2461	-2,06	12,46	122,8
MD05-2949	2471	-2,20	12,46	123,4
MD05-2949	2481	-2,04	11,61	124,1
MD05-2949	2491	-1,99	12,98	124,7
MD05-2949	2501	-2,21	11,44	125,4
MD05-2949	2511	-2,31	11,82	126,0
MD05-2949	2521	-2,25	10,81	126,7
MD05-2949	2531	-2,32	10,91	127,3
MD05-2949	2541	-2,42	6,54	128,0
MD05-2949	2551	-2,23	6,11	128,3
MD05-2949	2561	-2,39	5,95	128,5
MD05-2949	2571	-2,34	6,21	128,8
MD05-2949	2581	-2,32	6,03	129,0
MD05-2949	2591	-2,29	5,66	129,3
MD05-2949	2601	-2,00	7,21	129,5
MD05-2949	2611	-2,08	6,31	129,8
MD05-2949	2621	-2,11	10,21	130,0
MD05-2949	2631	-1,79	7,91	131,0
MD05-2949	2641	-1,74	4,73	132,0
MD05-2949	2651	-1,32	2,62	133,0
MD05-2949	2661	-1,17	1,41	134,0
MD05-2949	2671	-0,96	0,25	135,0
MD05-2949	2681	-1,27	0,69	140,0
MD05-2949	2691	-0,79	0,58	140,3
MD05-2949	2701	-0,83	0,40	140,7
MD05-2949	2711	-0,88	0,32	141,0
MD05-2949	2721	-0,78	0,19	141,3
MD05-2949	2731	-0,85	0,23	141,7
MD05-2949	2741	-0,83	-	142,0
MD05-2949	2751	-0,91	0,26	142,3
MD05-2949	2761	-0,75	-	142,7
MD05-2949	2771	-0,85	0,06	143,0
MD05-2949	2781	-0,84	-	143,3
MD05-2949	2791	-0,68	0,07	143,7
MD05-2949	2801	-0,68	-	144,0
MD05-2949	2811	-0,67	0,07	144,3
MD05-2949	2821	-0,73	-	144,7
MD05-2949	2831	-0,65	0,04	145,0

Core	Depth (cmbsf)	δ ¹⁸ Ο	Fine Aragonite < 63 μm (%)	Age (cal yr BP)
CH0288-035	0	-1,81	74,0	0,0
CH0288-035	8	-2,17	70,1	1,7
CH0288-035	18	-2,11	61,5	3,8
CH0288-035	30	-2,07	70,1	8,6
CH0288-035	39	-1,76	60,4	12,2
CH0288-035	49	-0,61	36,2	17,0
CH0288-035	58	-0,33	22,4	21,7
CH0288-035	68	0,25	27,9	27,0
CH0288-035	79	_	38,0	32,8
CH0288-035	89	-0,77	37,1	38,0
CH0288-035	99	-0,54	49,3	40,9
CH0288-035	139	-0,65	41,2	52,4
CH0288-035	148	-0,97	36,0	55,0
CH0288-035	160	-0,28	29,9	60,1
CH0288-035	168	-0,27	36,0	64,0
CH0288-035	180	-0,59	40,0	69,8
CH0288-035	189	-1,20	51,8	72,1
CH0288-035	229	-1,05	62,0	77,7
CH0288-035	238	-1,44	65,1	79,0
CH0288-035	259	-1,75	60,3	82,0
CH0288-035	279	-1,41	45,0	85,9
CH0288-035	289	-1,44	51,0	87,8
CH0288-035	298	-1,32	59,9	89,5
CH0288-035	308	-1,33	67,7	91,5
CH0288-035	329	-0,84	59,9	95,5
CH0288-035	348	-1,17	62,0	99,2
CH0288-035	394	-1,08	67,0	108,1
CH0288-035	409	-1,36	60,0	111,0
CH0288-035	410	-1,44	67,6	111,2
CH0288-035	447	-1,62	-	118,3
CH0288-035	448	-1,45	73,0	118,5
CH0288-035	467	-1,76	70,1	122,2
CH0288-035	497	-2,00	67,3	128,0
CH0288-035	508	-1,73	67,9	130,5
CH0288-035	537	-1,49	-	137,0
CH0288-035	548	-0,27	36,6	139,5
CH0288-035	558	-0,27	50,1	141,8
P7102-14	3,5	-1,93	-	1,0
P7102-14	21	-	74,1	2,1
P7102-14	35	-	75,6	3,0
P7102-14	47,5	-2,04	-	3,8
P7102-14	57,5	-1,81	70,0	4,4
P7102-14	78	-1,67	76,1	5,7
P7102-14	91,5	-1,36	_	9,0
P7102-14	94	_	42,5	9,6
P7102-14	95	-	41,2	9,8

P7102-14	101,5	-0,71	30	11,4
P7102-14	101,5	0,20	47,5	27,0
P7102-14	120,5	-0,27	47,5	34,0
P7102-14	120,3		37,2	40,0
P7102-14	140,5	-0,56	25,3	48,0
P7102-14	140,5	-0,59	50,0	55,0
P7102-14	160,5	-0,03	34,0	57,8
P7102-14	173	-0,03	44,0	61,4
P7102-14				,
P7102-14	180,5 192	-0,59	47,9 58,0	63,5 66,8
P7102-14	200,5	-0,86	54,9	69,2
P7102-14				
P7102-14	210,5	-0,85	57,7	72,1
P7102-14	220,5	-1,01	57,1	74,9
P7102-14	230,5	-0,73	62,1	77,7
P7102-14	245,5	-1,24	62,0	82,0
P7102-14 P7102-14	260,5	-0,94	65,3	85,5
P7102-14 P7102-14	270,5	-1,13	62,5	87,9
P7102-14 P7102-14	280,5	-1,11	67,7	90,3
	290,5	-1,28	-	92,6
P7102-14	300,5	-0,88	68,0	95,0
P7102-14	313,5	-1,32	64,2	98,0
P7102-14	320,5	-1,05	67,6	99,7
P7102-14	340,5	-1,42	-	104,4
P7102-14	350,5	-1,25	-	106,8
P7102-14	364,5	-1,50	72,4	110,1
P7102-14	370,5	-1,58	-	111,5
P7102-14	378,5	-1,78	-	113,4
P7102-14	400,5	-1,94	77,1	118,6
P7102-14	412	-	77,2	121,3
P7102-14	440,5	-2,24	81,0	128,0
P7102-14	450,5	-1,77	-	129,7
P7102-14	465	_	73,1	132,2
P7102-14	474,5	-1,61	66,2	133,9
P7102-14	484,5	-0,27	42,1	135,6
P7102-14	494,5	0,08	48,0	137,3
P7102-14	505	-	42,0	139,1
P7102-14	510,5	-0,04	-	140,1
P7102-14	514	_	44,0	140,7
P7102-14	520,5	0,33	_	141,8
P7102-14	524	_	53,0	141,8
P7102-14	530,5	-0,14	63,9	143,0
P7102-14	545,5	-0,10	51,0	145,0
P7102-14	550	_	54,8	-
CH0288-108	0	-2,01		0,0
CH0288-108	10	-2,03	-	3,0
CH0288-108	20	-2,04	-	6,0
CH0288-108	30	-1,83	-	9,0
CH0288-108	40	-1,92	-	12,0

CH0288-108	50	-1,12	-	15,0
CH0288-108	60	-0,49	-	18,0
CH0288-108	70	0,10	-	21,0
CH0288-108	80	0,05	-	24,0
CH0288-108	90	0,10	-	27,0
CH0288-108	100	-0,30	-	32,0
CH0288-108	110	-0,39	_	37,0
CH0288-108	120	-0,49	_	42,0
CH0288-108	142	-0,52	_	53,0
CH0288-108	150	-0,70	_	57,0
CH0288-108	160	-0,24	_	62,0
CH0288-108	170	-0,61	_	64,2
CH0288-108	187	-0,81	_	68,0
CH0288-108	190	-0,85	_	68,7
CH0288-108	240	-1,37	_	79,8
CH0288-108	250	-1,45	_	82,0
CH0288-108	260	-1,31	_	84,6
CH0288-108	268	-1,02	_	86,6
CH0288-108	280	-0,96		89,7
CH0288-108	290	-1,50		92,2
CH0288-108	310	-1,42		97,3
CH0288-108	318	-1,42	_	99,4
CH0288-108	340	-1,24	_	105,0
CH0288-108	359	-1,24	_	109,9
CH0288-108	364		-	
CH0288-108	372	-1,27 -1,00	_	111,1 113,2
CH0288-108	380	-1,26	-	
CH0288-108	390	· ·	_	115,2
CH0288-108	401	-1,59 -1,71	-	117,8
CH0288-108			-	120,6
CH0288-108	410	-2,01	-	122,9
CH0288-108	420	-2,18	-	125,4
CH0288-108	430	-2,27	-	128,0
CH0288-108	440	-1,68	-	129,1
CH0288-108	490	-1,58	-	134,5
MD03-2632	500	-0,05	-	135,6
MD03-2632	510	0,21	-	136,7
MD03-2632	520	-0,04	-	137,8
MD03-2632	530	0,19	-	138,9
MD03-2632	540	0,28	-	141,8
	550	-0,32	-	150,4
MD03-2632	562	-0,52	-	160,8
MD03-2632	570	-0,37	-	167,7
MD03-2632	580	-0,42	-	176,4
MD03-2632	590	-0,07	-	185,0
MD03-2632	600	-0,18	-	186,6
MD03-2632	610	-0,84	-	188,1
MD03-2632	620	-1,26	-	189,7
MD03-2632	628	-1,12	-	190,9

MD03-2632	680	-1,45	-	199,0
MD03-2632	690	-1,38	-	200,4
MD03-2632	700	-1,28	_	201,8
MD03-2632	710	-1,18	_	203,2
MD03-2632	718	-1,27	-	204,4
MD03-2632	800	-1,49	-	215,9
MD03-2632	820	-1,51	-	218,8
MD03-2632	830	-1,49	-	220,2
MD03-2632	840	-0,60	-	221,6
MD03-2632	850	-0,39	-	223,0
MD03-2632	860	-0,80	-	227,8
MD03-2632	870	-1,37	-	232,5
MD03-2632	880	-1,67	_	237,3
MD03-2632	890	-2,01	_	242,0
MD03-2632	900	-1,26	_	243,4
MD03-2632	910	-0,21	_	244,9
MD03-2632	920	-0,18	_	246,3
MD03-2632	925	-1,16	_	247,0
MD03-2632	960	0,02	_	252,0
MD03-2632	970	-0,10	_	259,8
MD03-2632	980	-0,23	_	267,6
MD03-2632	990	-0,16	_	275,4
MD03-2632	1000	0,00	_	283,2
MD03-2632	1010	-0,76	_	291,0
MD03-2632	1020	-0,64	_	292,3
MD03-2632	1030	-0,61	_	293,7
MD03-2632	1040	-0,63	_	295,0
MD03-2632	1050	-0,38		296,3
MD03-2632	1060	-0,50	-	297,7
MD03-2632	1082	-0,81	_	300,6
MD03-2632	1088	-0,99	-	301,4
MD03-2632	1144	-1,12	-	308,9
MD03-2632	1150	-1,05	_	309,7
MD03-2632	1160	-1,15	_	311,0
MD03-2632	1170	-0,97	_	312,3
MD03-2632	1180	-1,10	_	313,7
MD03-2632	1213	-1,16	_	318,1
MD03-2632	1220	-0,80	_	319,0
MD03-2632	1230	-1,52	_	321,8
MD03-2632	1250	-1,00	_	327,3
MD03-2632	1260	-1,19	_	330,1
MD03-2632	1283	-1,49	_	336,4
MD03-2632	1290	-1,55	_	337,4
MD03-2632	1300	-1,21	_	338,1
MD03-2632	1310	-0,17	_	338,8
MD03-2632	1395	0,22	_	345,0
MD03-2632	1400	0,06	_	346,1
MD03-2632	1410	-0,05	_	348,4

				1
MD03-2632	1430	-0,15	_	352,8
MD03-2632	1440	-0,20	_	355,1
MD03-2632	1450	0,13	-	357,3
MD03-2632	1460	0,01	-	359,6
MD03-2632	1493	-0,76	_	366,9
MD03-2632	1500	-0,77	_	368,5
MD03-2632	1510	-0,45	_	370,7
MD03-2632	1520	-0,62	_	373,0
MD03-2632	1530	-0,59	_	375,2
MD03-2632	1540	-1,02	_	377,5
MD03-2632	1550	-0,75	_	379,7
MD03-2632	1561	-1,21	_	382,2
MD03-2632	1596	-0,99	_	390,0
MD03-2632	1600	-1,05	_	391,1
MD03-2632	1610	-1,43	_	393,7
MD03-2632	1620	-1,20	_	396,4
MD03-2632	1720	-1,48	_	423,0
MD03-2632	1730	-1,60	_	424,6
MD03-2632	1740	-1,49	_	426,1
MD03-2632	1750	-1,44	_	427,7
MD03-2632	1760	-1,47	_	429,2
MD03-2632	1770	0,10	_	430,8
MD03-2632	1780	-0,31	_	432,3
MD03-2632	1790	-0,02	_	433,9
MD03-2632	1800	0,45	_	435,4
MD03-2632	1810	0,48	_	437,0